# Distrive

# Prof

### **.**

## MANSEHRA







# DISTRICT PROFILE MANSEHRA

District Profile - Mansehra Earthquake Reconstruction and Rehabilitation Authority Prime Minister's Secretariat, Islamabad

Website: <a href="http://www.erra.gov.pk">http://www.erra.gov.pk</a>

Published: July 2007 For official use only

Copyright © Earthquake Reconstruction and Rehabilitation Authority and Affiliates

Compiled by: District Reconstruction Unit (DRU) – Mansehra

Consolidated and designed by: ERRA Knowledge Management Cell (KMC)

Printed by: Kamran Printers, Blue Area, Islamabad. Tel: +92-51-2872765

### PREFACE

The Reconstruction and Rehabilitation Programme implementation took off in April 2006. By that time, ERRA had already gained momentum in the planning and strategy development and started devolving responsibilities with due focus on building capacity of its affiliates, SERRA/PERRA and DRUs.

The enormity, complexity and diversity of reconstruction and rehabilitation programme afforded unparallel experiences that opened new avenues for learning to people within the organization, as well as to stakeholders, development practitioners, planners and managers, academic institutions and international community. One such avenue led to the development of District Profiles of the nine earthquake affected districts.

The impediments faced in collecting accurate data for damage assessment of the earthquake and for planning reconstruction strategies was a sufficient indicator for ERRA to address the deficiency timely and pragmatically to ensure that such a situation would not be repeated in the future.

Therefore, ERRA, together with its affiliates SERRA/PERRA and DRUs, initiated compilation of available district specific data/information on relevant socio-economic and physical indicators in the form of District Profile to serve as a baseline and a reference point for planning and monitoring progress of work.

The first District Profile has been completed in July 2007. It will be updated regularly with information received from the field through MIS reporting mechanism on the progress of each programme sector with necessary analysis.

The document, it is hoped, will become a useful source of information on district's progressive development under the reconstruction and rehabilitation programme.

I avail this opportunity to thank ERRA team and its affiliates for dedicating their time and efforts to prepare the document, and our development partners for their encouragement and support in the process.

Altaf M. Saleem

Majorbelum

Chairman

### **ACKNOWLEDGEMENTS**

The Earthquake Reconstruction and Rehabilitation Authority (ERRA) is grateful to the Government of Azad Jammu and Kashmir (AJK) and the Government of the North West Frontier Province (NWFP), State/Provincial Reconstruction and Rehabilitation Agencies (SERRA/PERRA), District Reconstruction Units (DRUs) and line departments for their cooperation and practical assistance in the collection, verification and consolidation of information for the District Profile.

ERRA is also thankful to UN-WFP and NESPAK for jointly providing useful maps for the districts, which are part of the profile.

Contributions and support by various Wings and Cells within ERRA to Knowledge Management Team in the process, is duly acknowledged.

Finally, it was a collective effort by the larger ERRA family that had received tremendous support from its partners in development, the G-7 group of donors. ERRA fully acknowledges their support.

Lt. Gen. Nadeem Ahmed

Deputy Chairman

**ERRA** 

Khadija Khan

Chief

Knowledge Management

### **CONTENTS**

	Details	Page
Preface		i
Acknowledge	ements	ii
Contents		iii
List of Tables	s and Figures	iv
Acronyms		V
<b>Executive Su</b>	mmary	vii
Chapter 1	Introduction	1
1.1	The Landscape and Physical features of the Area	1
1.2	Industry, Trade and Commerce	3
1.3	The People	3
1.4	Roads	3
1.5	Telecommunication	3
1.6	Power	4
1.7	Administration	4
1.8	Important Places	4
Chapter 2	Pre Earthquake Socio-Economic and Physical	5
•	Indicators - Baseline – 1998 District Census Report	
	with update on Selected Indicators	
2.1	Overview	5
2.2	Sector-Specific Information	5
Chapter 3	Extent of Damages due to Earthquake and	11
•	Sector-Wise/Year-Wise Reconstruction Plan	
3.1	Housing Sector	11
3.2	Livelihood	12
3.3	Education	15
3.4	Health	17
3.5	Water and Sanitation	19
3.6	Governance (Administrative Infrastructure)	20
3.7	Power (Electricity)	22
3.8	Transport Sector	23
3.9	Telecommunication	25
3.10	Social Protection	25
3.11	Environment	26
3.12	Tourism and Industry	27
	A. Annual Work Plan; List of Projects/Schemes	31
	B. List of Union Councils	59
Annexes	C. Key responsible agencies and contacts in the	63
	District	
	D. Map of Mansehra District	-

### LIST OF TABLES & FIGURES

S. No.	Tables	Page
1	Area and Population	6
2	Housing Stock	6
3	Agriculture and Livestock	7
4	Veterinary Services	7
5	Minerals in Million Tons	7
6	Industry in Numbers	7
7	Health Facilities in Number	8
8	<b>Education Institutions in Numbers</b>	8
9	Extent of Damages – Housing Sector	11
10	Employment Losses - NWFP	13
11	Extent of Damages to Crop, Livestock and Irrigation	13
- 10	Sector - NWFP	
12	Damages and Reconstruction Plan of Livelihood Buildings	14
13	Extent of Damages to Education Sector	15
14	Tehsil wise Distribution of Reconstruction work – Education Sector	16
15	1st year Reconstruction Plan and Pledged projects –	16
13	Education Sector	10
16	Details of Pledged Projects – Education sector	16
17	Extent of Damages to Health Sector	17
18	Year Wise Reconstruction Plan - Health Sector	18
19	<b>Extent of Damages to Water Supply Schemes</b>	19
20	Water and Sanitation Reconstruction Plan and Budget	19
21	<b>Extent of Damages to Governance Buildings</b>	21
22	Year-Wise Financial Plan -Governance Sector	21
23	Tehsil-Wise Reconstruction Plan of Governance Buildings	21
24	Tehsil-Wise Work Status of Governance Buildings	22
25	<b>Extent of Damages to Power Sector</b>	22
26	Financial Phasing of Electric Power Distribution	23
	Reconstruction and Rehabilitation Plan	
27	<b>Reconstruction Plan of Roads by the District Government</b>	24
28	<b>Extent of Damages to the Environment Sector</b>	26
29	Reconstruction Plan -Environment Sector	27
	Figures	
1	Employment Losses – NWFP	13
2	Education Sector Urban – Mansehra	15
3	Education Sector Rural - Mansehra	15

### **ACRONYMS**

ADB Asian Development Bank

AWP Annual Work Plan
BHU Basic Health Unit

CDWP Central Development Working Party

**DFID** Department for International Development

DHQ District Headquarters

**DRAC** District Reconstruction Advisory Committee

**EDO** Executive District Officer

ERRA Earthquake Reconstruction & Rehabilitation Authority

**GOVT.** Government

**GPTI** Government Poly Technical Institute

GTVC (W) Government Technical Vocational Centre for Women

LHV Lady Health Visitor

LSDD Live Stock and Dairy Department

MCH Mother - Child Health

NADRA National Database Registration Authority

NESPAK National Engineering Services Pakistan (PVT) Limited

NGO Non Governmental Organization

NWFP North West Frontier Province
PC-I Planning Commission Form

PDWP Provincial Development Working Party

PERRA Provincial Earthquake Reconstruction & Rehabilitation

Agency

PHED Public Health Engineering Department

PRC Provincial Reserve Centre
PTA Parent Teacher Association

RHC Rural Health Centre

**RWSSP** Rural Water Supply & Sanitation Project

STC Staff Training Centre

S&L Schools & Literacy

TMA Tehsil Municipal Administration

UC Union Council

**UNICEF** United Nations Children's Fund

W&S Works & Services

WATSAN Water Supply & Sanitation

WB World Bank

WSS Water Supply Scheme

### **EXECUTIVE SUMMARY**

The District Profile Mansehra was initiated in order to document overall earthquake damage and reconstruction scenario which could be used as a ready reference point on information for the planning and development purposes. The document contains three chapters. Chapter one is the introductory chapter, second chapter gives tabulated information about the district before the earthquake and last chapter assesses the damages due to earthquake and subsequent reconstruction plans.

Mansehra was a large district with a total area of 4,579 sq km. According to 1998 Census Report its total population is 1,152,839 with an average annual growth rate of 2.4%. The other socioeconomic indicators were; life expectancy 63 years, household size 6.7 persons, literacy rate 36.3 and disabled population 1.6%. Most of the population (84.3%) had their own houses. Only 32.1% of the population has the facility of drinking water inside their homes.

The growth in the social sector could not be gauged accurately due to inconsistency in data. However, there is slight growth in the education institutions. The number of higher secondary schools increased from 13 to 16, high schools from 96 to 105, middle schools from 160 to 179 during the period of 1998 to 2005. As far community/public health facilities are concerned, there is no significant increase over the period from 1998 to 2005.

Mansehra District was the worst affected district of NWFP in the earthquake in terms of human losses and destruction of physical infrastructure. According to district government 15,997 persons died while 9,903 were injured due to earthquake. Besides the loss of precious human lives, the number of housing units destroyed due to disaster was also implacably higher. As many as 108,283 housing units were completely destroyed and 34,001 partially damaged. Balakot city, which is part of Mansehra District was located on the fault line. Due to this it has been declared RED ZONE and plan is made to relocate it to a new place called Bakriyal.

Education sector faced very heavy damages in terms of buildings. Besides, loss of lives of the students and teachers was unimaginably higher. There were 935 institutions recorded as fully damaged and some 624 were partially damaged in the earthquake.

The district has suffered a significant loss of livelihood due to the earthquake that has caused damage to the land, crops, livestock, and infrastructure.

The Earthquake Reconstruction and Rehabilitation Authority (ERRA) in close collaboration with the Government of NWFP, Provincial Reconstruction and Rehabilitation Agency (PERRA), District Reconstruction Unit (DRU), line departments and development partners has launched a comprehensive reconstruction programme consisting of 12 major sectors. According to the programme, a significant financial and technical investment will be made in the district which will be rationally distributed across sectors to ensure a balanced development.

### Chapter 1

### Introduction<sup>1</sup>

Immediately after the earthquake, the need for collecting information became critical to make an accurate damage assessment of the economic and physical losses which were crucial for planning reconstruction and rehabilitation of the affected area. It was realized that there was not only a lack of information, but also the sources of information were scattered and in a variety of forms. A lot of data had to be restructured by the experts from the Census Reports of 1998 and the provincial government and line departments' internal reports; and projections were made where needed, to produce the preliminary damage assessment.

In the following phase of planning, most of the above baseline information was complemented with second round of sector wise assessment to evolve strategies and refine plans in the context of government policy to rationalize the reconstruction process.

As far district specific information is concerned, there used to be a document called gazetteer. The existing district gazetteers have not been updated over time and therefore are out of synch with the current requirements of planning and policy making.

ERRA took a considered decision to address the situation and accordingly undertook the initiative for developing District Profiles to serve as a complete account of a district's state and situation of development reflected in pre and post earthquake socio-economic and physical indicators, earthquake damages, reconstruction plans and the progress over the life time of ERRA.

### The Landscape and Physical Features of the Area

Mansehra District of NWFP consists of three tehsils - Mansehra, Oghi, and Balakot and provincially administers tribal area (PATA) of Kala Dhaka. The District is located from 34° - 14′ to 35° - 11′ north latitudes and 72° - 49′ to 74° - 08′ east longitudes. Its total area is 4,579 square kilometers.

Mansehra makes its boundary on the north to Kohistan and Battagram districts, on the east to Muzaffarabad district of Azad Jammu & Kashmir, on the south to Abbottabad and Haripur districts and on the west to Shangla and Buner districts.

At the time of Alexander the Great, this area was part of District Hazara and was named as Urasha. In seventeenth century, it was part of the kingdom Valu-Lashi in North West of Kashmir. It was called as Pakhli Sarkar during Mughal period. After Mughal period, in 17<sup>th</sup> century, Swatis, a local pathan tribe which was driven out of Swat, invaded this area. Turks were defeated and driven out of the area by Swatis. When Mukhan Singh, Governor of Rawalpindi invaded Hazara in early 19<sup>th</sup> century, Sikh rule started in the area. In the succeeding years Ranjeet Singh occupied the area. Afterwards, Sardar Hari Singh, Governor of Kashmir dominated the area by defeating Tanolis and Jadoons.





<sup>&</sup>lt;sup>1</sup> 1998 District Census Report of Mansehra

By 1825 the whole area, except Kaghan, was under Sikh rule. The following picture of Gurdawara with today serves as municipal library shows the Sikh rule in the area. In 1828, Mujahideen led by Syed Ahmad Ali rose against Sikhs but were defeated. They appeared again by 1930 and captured some part of the area, but in an engagement at Balakot, Mujahideen were defeated. Afterwards, the the area came under the British rule.



The name of District 'Mansehra' is derived from its headquarters town Mansehra. It is named after Man Singh, the Governor General under the rule of Ranjit Singh.

Mansehra District is dominated by high mountains, varying in elevation from 200 meters in the south to over 4500 meters above sea level in the north. The famous Babusar pass is situated on the north-eastern boundary of the district. The Nanga Parbat Mountain is located about 40 kilometers from the north eastern boundary of the district.

The climate is cold in much winter and pleasantly warm in summer. The northern part like Kaghan valley is cold in summer and extremely cold in winter and it receives heavy snow fall. District has two distinct seasons; the summer season which lasts from April to September and winter season which is from October to March. The mean maximum and minimum temperatures during the month of June are about 35° C and 21° C respectively. During the coldest month of January, the mean maximum and minimum temperatures are 14° C and 2° C.

There are two cropping seasons in the district. One is called 'Kharif' which ranges from May to September. Maize, rice and seasonal vegetables are grown in this season. Second is called 'Rabi' which ranges from the month of October to March. Wheat, peas and other seasonal vegetables are grown in this season. Due to favorable climatic conditions, the district is rich in vegetables and fruit. Cabbage, carrot and reddish in vegetables and peaches, plums and pears in fruit are grown in the area.

District Manshera is rich in flora. A variety of herbs is found throughout the district. Many of these herbs are used for medicinal purposes. These include Gulkhaira, Khtmi, Musli Sufead, Kadpai, Thandibotti, Sumal, Kakul, Ispaghol, Patris, Manira, Chora, Banafsha, Bantol, Chau, Kuthi Raisha Khatmi and Nera. A large variety of fauna is also available in the district. This includes leopard, porcupine, black bear, monal, koklas pheasant, jackal, wild goat, brown bear, wolf and other migratory birds.

There are two major rivers in the district known as River Kunhar and River Siran. River Siran passes through the Pakhal valley and irrigates major part of the land. River Kunhar starts from lake Saiful-Muluk and after falling some congruent paths reaches Balakot and Garhi Habibullah from where it turns to Muzaffarabad. It then meets River Neelum.

Mansehra District has natural resources that are extracted from mines. In Kaghan, ores of paradox, whereas in Oghi and Battal ores of graphite have been discovered.

### 1.2 **Industry, Trade and Commerce**

People of the district are involved in various trade, business and labour activities. People are also employed in government sector. A large number of people have gone abroad mostly to Middle Eastern countries especially Saudi Arabia and United Arab Emirates, to earn their livelihoods. People are also significantly involved in the field of agriculture. Besides this, transport is another business for the people of District Mansehra.

### 1.3 The People

Mansehra District comprises of different groups of people from diverse ethnic backgrounds. These include Gujar, Swati, Tanoli, Syed and Awan. Locally cultivated wheat, maize and rice are generally used in food by the people of the area. Curry, called as 'salan' is the essential constituent of meals which is eaten with rice or wheat bread (rotti). People of the area wear traditional dress consisting of shalwar (loose trouser), kameez (long shirt) and turban. Women add chaddar or dopata in addition to the shalwar and kameez.

### 1.4 Roads

Mansehra is connected with other districts of NWFP and AJK, by road network. No airport is available. Total road network as per 1998 Census Report pre– earthquake is:

Metalled road 473 km Fair-weather road 277 km

There are two national Highways namely; Karakoram Highway (KKH) and Mansehra Narran Jalkhat (MNJ) road. The former serves as a link to rest of Pakistan and the Northern Areas while the latter originates from KKH in Mansehra city and links Kaghan valley with rest of the country. It also connects to important places in the Kaghan Valley, such as Naran, Shogran, Lake Saiful Muluk and Babusar Top. The KKH passes through the district. However, both roads are prone to frequent land-slides, especially during the rainy season.

### 1.5 **Telecommunication**

The Pakistan Telecommunication Company Ltd. (PTCL) with an extensive telephone network operates in the district. All the main towns in the district have connectivity with 28,377 telephone lines. All cellular phone companies are functioning with considerable coverage in all major towns. In addition, internet facility is also available in major towns of the district while connection speed remains a problem.



### 1.6 **Power**

Mansehra is linked with national grid system spread across the country for supply of electric power. The distribution network within the district is the responsibility of Peshawar Electricity Supply Company (PESCO). Most of the villages and towns are quite well serviced in terms of electric power with 137,689 connections of which 136,720 are domestic connections followed by 859 industrial connections.

### 1.7 Administration

Under the Local Government Act 2001, the District Nazim is the administrative head of the District Government; while District Coordination Officer (DCO) heads the administrative machinery. Each line department is headed by an Executive District Officer (EDO). Tehsil Municipal Administrations of Mansehra, Balakot and Oghi are led by respective Tehsil Nazims while Kala Dhaka is administered through an Administrative Officer directly responsible to the DCO.

### 1.8 **Important Places**

The district is very famous from tourism point of view. The main tourist sites in the district include Baffa, Dadar, Balakot, Kaghan Valley, Oghi, Shogran, Naran and the famous lake Saiful-Muluk. Besides, the famous shrines of Shah Ahmad Shaheed and Shah Ismail Shaheed, who fought the battle with Sikhs in 19<sup>th</sup> century, are also historic places to visit.

### Chapter 2

### **Pre-Earthquake Socio-Economic and Physical Indicators Baseline District Census Report 1998 with Updates on Selected Indicators**

### 2.1 **Overview**

According to 1998 District Census Report, Mansehra has a population of 1,152,839 with an annual growth rate of 2.4 percent. The average household size, both for rural and urban areas, is 6.7 persons.

Out of the total district population, 1,091,463 (94.7%) is living in rural areas. The male to female sex ratio in rural and urban areas of the district is 98 and 106 respectively. This higher sex ratio in urban areas could be due to sex selective migration to these areas.

The disabled population constitutes 1.6% of the total population. Among them almost two-third is male and one-third is female.

The literacy rate of District Mansehra is 36.3%. It is 50.9% for male and 22.7% for female. The literacy rate is much higher in urban areas as compared to rural areas both for male and female i.e. 44.3% and 19.9% for urban and rural areas, respectively.

For the total population aged 18 years and above, 67.2% has attained National Identity Cards. The rate is 81.8% for male and 54.3% for female. Rural and Urban population share, in this regards, is 66% and 79% respectively.

As far the type of construction, 62.6% rural and 79.8% urban housing units are build with backed bricks, blocks or stones, whereas 34.5% rural and 17.8% urban housing units are build with un-backed bricks. Only 1.4% are build with wood or bamboo. According to 1998 District Census Report, there are 34.4% housing units having one room, 61.4% with 2-4 rooms and 4.2% with five and more rooms. At average one housing unit has 2.1 rooms and there are 6.7 persons per housing unit.

### 2.2 **Sector-Specific Information**

The information given in the following tables to establish a pre-earthquake baseline is primarily taken from District Census Report of Mansehra - 1998. It has been updated, wherever possible with the help of information from various other sources.



					Table 1	
		AREA				
Area in sq. km			4,:	579		
	<b>Population</b>					
<b>Social Indicators</b>	1998					
	Total	Rural	Urban	Male	Female	
Population 1998 (in thousand)	1152,839	1091,463	61,376	572,881	580,958	
Household Size (in No.s)	6.7 person	6.7	7.2			
Annual Growth Rate %	2.4	2.37	2.95			
Life Expectancy	63 Years					
Literacy Rate	36.3					
Enrolment Ratio	36.6	35.3	60.8	47.0	26.4	
Child Mortality per 1000	NA					
Under 10 Population Vaccination Ratio %	71.1	70.5	83.9	37.4	33.4	
Labor Force Participation	44.2					
Economically Active Population	19.1	19.0	22.2	37.7	0.9	
Disabled Population	1.6			66%	34%	

			Table 2
Но	using Stock		
Housing and Physical Facilities Indicators	Total	Rural	Urban
Housing Units in No.s	NA		
Ownership %	84.3	85.1	67.4
Construction M	aterial Used in	Walls %	
Baked Bricks/Blocks/Stones %	63.5	62.6	79.8
Unbaked Bricks/Earth Bond %	33.6	34.5	17.8
Wood/Bamboo %	1.4	1.4	0.9
Others %	1.5	1.5	1.5
Construction	Material Used in	Roof	
RCC/RBC %	12.1	9.5	61.7
Cement/Iron Sheets %	19.3	19.4	17.2
Wood/Bamboo %	64.7	67.1	18.1
Others %	3.9	4.0	3.0
<b>Availability</b>	of Drinking Wa	ter	
Availability of drinking water inside house %	32.1	29.6	79.7
Availability of drinking water outside house %	67.9	70.4	20.3
Availability of electricity %	49.1	46.9	92.2
Avail	ability of Fuel		
Wood	94.0	96.8	40.7
Kerosene Oil	1.4	1.2	6.1
Gas	3.5	0.9	51.6
Others	1.1	1.1	1.6

		Table 3				
Agriculture & Livestock						
Livelihood Indicators	Area (Hectares)	Production (Metric Tons)				
	Major Crops					
Maize	57247	102782				
Wheat	39340	58338				
Rice	2702	6281				
Sugar Cane	4	125				
Potato	79	801				
Barley	580	656				
Onion	23	239				
Livestock in Nos.						
Cattle	159	144				
Buffalo	172	2957				
Sheep	69	173				
Goat	206	206714				
Horse	4109					
Mule	31	3103				
Donkey	324	473				
Domestic Poultry	805	5340				

	Table 4				
Veterinary Services					
Livestock Treatment Number					
Centers					
Veterinary Hospital	5				
Dispensaries	14				
First Aid Centers	17				
Laboratories	-				
Artificial Insemination Centers	-				
Govt. Livestock/ Poultry Farm Center	-				

	Table 5				
Minerals					
Mineral	Quantity (million tons)				
Granite	160				
Marble	30				
Phosphate	30				
Coal	312				
Feld Spar	6125				

			Table 6
Indi	ustry in Nu	ımbers	
Industry	Total	Sick	Labor
	Units	Units	
Within Industrial Estate	111	-	Not available
Out of Industrial Estate	44	25	162

		Table 7					
Health Facilities in Numbers							
Type of Health Facility	Type of Health Facility 1998 2004						
Combined Military Hospital CMH/ DHQH	1	01					
Hospitals	12	12					
Dispensaries	-	24					
Rural Health Centers	08	08					
Basic Health Units	58	58					
Civil Dispensaries	18	21					
M.C.H. Centers	03	03					
T.B. / Leprosy Centers	-	4					

		Table 8
Education	on Institutions in N	Numbers
<b>Education Facilities</b>	1998	2004-2005
Hazara University	-	1
Post Graduate Colleges	-	2
Degree Colleges for Boys	-	3
Degree Colleges for Girls	-	1
Higher Secondary Schools for Boys	11	14
Higher Secondary Schools for Girls	2	2
High Schools for Boys	70	79
High Schools for Girls	26	26
Middle Schools for Boys	115	122
Middle Schools for Girls	45	57
Primary Schools for Boys	883	-
Primary Schools for Girls	-	3

### **Statement for Prior Clarification**

The Third Chapter comprises of figures and statistics on Extent of Damages and Reconstruction Plans which have been taken from the Preliminary Damage Assessment Report by ADB/WB, ERRA's Sectoral Strategy Documents and input from the respective DRU. Moreover, figures of 2nd assessment carried out in Housing Sector have been incorporated. Data regarding power sector has been taken from PESCO. The exercise for specific need-base re-assessments and reconciliation of project level planning is underway. Any new project identified and agreed upon by ERRA will be incorporated in the strategies in due course of time.

### Chapter 3

### Extent of Damages due to Earthquake and Sector-Wise / Year-Wise Reconstruction Plan

The earthquake of October 2005 affected almost all aspects of socio-economic life of the people as well as physical infrastructure of the district. As reported by the District Government, the loss of human lives in Mansehra was 15,997 while 9,903 persons were injured. In addition, a huge number of population was displaced. As a result a total of Rs.256.891 billion has been paid as compensation for deaths and injuries in the district as of June, 2006.

### 3.1 **Housing Sector**

### **Extent of Damages**

Private housing sector suffered a huge loss in the district; as many as 108,283 (71%) houses were completely damaged/destroyed and 34,001 (22%) were partially damaged while 10,673 (7%) were negligibly damaged. A sum of Rs.5,910.550 million has been paid by June 2006 on account of compensation. The obvious reason for this heavy damage was the location of epicenter of the earthquake close to Mansehra while Balakot was on the fault line. As a result housing units in Balakot town and its surrounding areas were fully destroyed. Similarly Siran valley and many other parts of the district received the brunt of the shock; resulting in the dislocation and destruction of not only houses in the private sector but also many government owned buildings and structures. Main cause of heavy destruction in housing sector is based on weaknesses of the structural design that could not sustain the seismic shock.

					Table 9			
Extent of Damages - Housing Sector								
Destroyed		Partially Damaged   Negligible Damaged						
No.	%	No.	%	No.	%			
1,08,283	71	34,001	22	10,673	7			
Source: Internal S	ources of E	RRA – Housing Se	ector					

### **Reconstruction Plan**

The reconstruction plan of Mansehra, as part of the overall Housing Reconstruction Strategy, consists of following two components:

- a. Rural Housing
- h. Town Planning.

### a. Rural Housing

ERRA with the assistance of Pakistan Army carried out a Housing Survey and engaged NADRA to establish a database that was used as the mechanism for screening the applications for eligibility and progressive disbursement of financial assistance for the reconstruction of private housing.



During the relief phase, the first installment of Rs.25,000 was made available under housing compensation to all those people whose houses were identified as fully or partially-damaged.

In order to ensure availability of construction material for housing, 73 construction material hubs have been established throughout the affected districts in NWFP; out of which 45 hubs are located in Mansehra District and reconstruction activity has gained considerable momentum<sup>2</sup>. As per 34<sup>th</sup> report of the Regional Housing Coordinator, NWFP dated May 30, 2007 a sum of Rs.5923.300 million has been disbursed to as many as 88,836 beneficiaries in Mansehra District. Training in seismically resistant house reconstruction has been planned and delivered through Housing Reconstruction Centers in the affected areas. In Mansehra District 32,526 individuals have received training in reconstruction skills namely plumbing, carpentry, masonry and as electrician.

### b. Town Planning

The city of Balakot received heavy damages due to the earthquake; as a result it has to be rebuilt at Bakriyal; for which 1120 kanals of land has been acquired as whole Balakot town, lying on the fault line, has been declared as Red Zone. The same has been vacated and construction thereon has been banned.

New Balakot is being planned with a 30-years vision for a population of approximately 50,000 people. It is being developed as 'Peripheral Geographical Region' in order to provide opportunity to revive its tourism and livelihood potential.

Funds for land acquisition of new Balakot city has been transferred to the account of District Officer (Revenue), Mansehra. Land acquisition process is being completed shortly.

### 3.2 Livelihood

### **Extent of Damages**

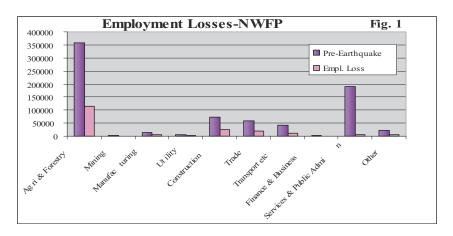
Details of district-wise damages to the livelihoods of people are not available. The total job losses for five affected districts of NWFP were 192,000 as indicated in ADB/WB report. However, according to preliminary estimation, there were direct and indirect losses to the sector of formal and non-formal employment as well as to agriculture, livestock, irrigation, etc. Besides losing physical livelihood means, people lost intangible social assets i.e. capacity to work and the environment; that would take long time to be restored to earlier state. Number and percentage of employment losses to major economic sectors was estimated as indicated in the following table:

<sup>&</sup>lt;sup>2</sup> ERRA Update on Construction Material Hubs



<sup>&</sup>lt;sup>1</sup> Internal Sources of DRU/ District Government

			Table 10					
Employment Losses - NWFP								
	Pre-							
Sectors	Earthquake	%	Empl. Loss					
Agriculture and Forestry	359,110	32	116,003					
Mining	2,933	39	1,157					
Manufacturing	14,515	34	4,881					
Utility	6,050	32	1,926					
Construction	73,292	32	23,781					
Trade	59,482	34	19,932					
Transport etc	40,590	27	10,886					
Finance and Business	3,752	33	1,255					
Services and Public Admin	188,876	3	5,627					
Other	22,406	31	6,936					
Total	771,005	25	192,385					
Source: ADB/WB Pakistan 20 Needs Assessment	005 Earthquake -	Prelimina	Source: ADB/WB Pakistan 2005 Earthquake - Preliminary Damage and					



Part of damages to livelihood could be gauged from the extent of efforts need to be undertaken to revive the livelihood of people, as detailed in the following table:

Table 11 Damages to Crop, Livestock, Irrigation Sector - NWFP								
Amount	Direct	Indirect	<b>Total Loss</b>					
in Rs. million	Damage	Damage						
Crop	746.8	182.8	929.6					
Livestock	3933.8	2370.0	6303.8					
Irrigation	83.7	-	83.7					
(in Rs. million)	4764.3	2552	7317.1					
(in US\$ million)	80.2	43.0	123.2					



### ii. Reconstruction Plan

### a. Livelihood (Cash Grants) Programme

The livelihood programme has one immediate intervention under the title of Livelihood Cash Grants Programme which focused on provision of cash grants to vulnerable families, selected on the basis of eligibility criteria, primarily to meet their immediate food and non-food needs over a period of six months. District Mansehra is the first district where the programme was launched with effect from May 20, 2006. The programme was being implemented progressively in all the affected districts between September, 2006 and June, 2007. A fixed amount of Rs.3000 per month was being provided to families fulfilling the criteria. As many as 47,800 affected families were provided Rs.860.400 million by 1st March, 2007 under the Cash Grants Programme The programme was given a further six months extension to assist the most vulnerable

families in the affected areas.

### b. Livelihood Core Programme

The livelihood core programme strategy focuses on rehabilitation of primary industry, small business and employment. The strategy is based on a participatory approach whereby villages/communities are being assisted in preparing Community Livelihood Rehabilitation Plans (CLRP) which shall be a set of prioritized needs. Once the plan is agreed/ approved, each village shall be eligible for Rs.750,000 grant to address the identified needs with the assistance of concerned government technical departments. The indicative eligible investments for this grant are livestock production, fruit and vegetable production, replacement and repair of damaged traditional irrigation systems, restoration of small access roads, rehabilitation of terraces, and rehabilitation of emergency employment centres and provision of micro finance facilities. The DRU based Livelihood Coordinators shall be the main focal persons to lead the planning and implementation process. A Livelihoods Coordination Forum, consisting of all projects and NGOs involved in livelihood related activities shall be the main coordination and approval forum.

With a view to enhance agriculture/ fruit production and overcome difficulties of the affected masses for rearing of livestock/ animals by use of innovative technologies and increased provision of extension services, the concerned line departments need to be strengthened and equipped to restore their capabilities to pre-earthquake levels. For this purpose a number of schemes have been approved for implementation, as reconstruction of offices of EDO (A), DO and AO are concerned those are being taken up during the first year of the reconstruction programme under the Governance buildings. However, information on total damaged buildings and financial requirements concerning Agriculture and Livestock is provided as under:

					Table 12		
Damages and Reconstruction Plan of Livelihood Buildings							
Completely	Partially	Total	2006-07 out of	Balance	Cost		
Damaged	Damaged		ERRA Fund	Balance	(M Rs.)		
28	4	32	17	15	65.209		
Source: Internal	Sources of DR	RU, Mans	ehra				



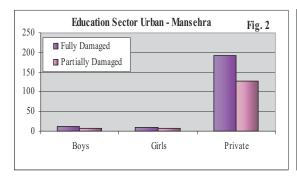
In order to accord due priority to livestock, six projects were prepared/ processed for reconstruction of Kaghan, Battal, Gari Habibullah, Sawn Mera and Morat Mera Veterinary Hospitals. The remaining damaged offices and residential buildings of the said Departments would be reconstructed/retrofitted during 2007-08. Besides, Lower and Upper Siran Canals are being reconstructed/ repaired with the assistance of Japan International Bank for Cooperation.

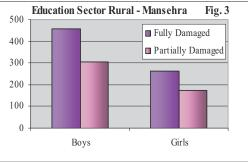
### 3.3 **Education**

### **Extent of Damages** i.

The damage to educational infrastructure in the district was very high as a total of 1,559 educational institutions both in rural as well as in urban areas were either destroyed or partially damaged. It also resulted in the loss of precious lives of a large number of students and the teachers who were present in those institutions at the time of earthquake. The damages to educational institutions in the district are given in the table below:

Table 13 Extent of Damages to Education Sector								
Primary through Rural Urban						Crond		
Higher Secondary Education Institutions	Boys	Girls	Total	Boys	Girls	Private	Total	Grand Total
Fully Damaged	459	262	721	12	10	192	214	935
Partially Damaged	306	175	481	8	7	128	143	624
Total	765	437	1202	20	17	320	357	1559
Source: WB/ADB Preliminary	y Survey							





### **Reconstruction Plan**

The reconstruction plan focuses on rebuilding the government educational facilities within a period of three years. In addition to the pledged 398 schools by NGOs, two colleges and 177 school buildings are being reconstructed during 2006-07 under 22 package projects; leaving 982 educational facilities to be reconstructed during next two years. As many as 50 school buildings have been tendered. Tehsil wise distribution of the reconstruction work is as follows:




Table 14 Tehsil Wise Distribution of Reconstruction Work – Education Sector						
Tehsil	Total PC-1 App/ Tendered Yet t					
	2006-07	Processed		tendered		
Balakot	58	58	-	58		
Mansehra	89	88	40	48		
Oghi	31	31	10	21		
Total	178	177	50	127		
Source: Internal Sources of DRU, Mansehra						

In education sector, the overall reconstruction plan for 1st year with details and status of projects is given in the following table:

Table 15  1 <sup>st</sup> Year Reconstruction Plan and Pledged Projects – Education Sector					
Tehsil	ERRA Fund				
·	1 <sup>st</sup> Year	Pledged	Total		
Balakot	58	118	176		
Mansehra	89	236	325		
Oghi	31	44	75		
Total	178	398	576		
Source: Internal Sources of DRU, Mansehra					

Under the ERRA policy of 'Build Back Better' specific seismically resistant building designs have been developed. The plan included state of the art equipment and facilities for both students and teachers. Due importance is being given to improve the quality of education through software component of Teacher's Training. The role of NGOs is commendable in reconstruction. The following table shows details of the pledged projects:

Table 16 Details of Pledged Projects – Education sector						
Tehsil	Total	Work Started (Ongoing)	Work Completed	Balance		
Balakot	118	10	1	107		
Mansehra	236	27	7	202		
Oghi	44	2	-	42		
Total	398	39	8	351		
Source: Internal Sources of DRU, Mansehra						





### 3.4 Health

### i. **Extent of Damages**

The damage caused by earthquake to the health infrastructure was very disruptive. A total of 43 health facilities were completely destroyed and 11 were partially damaged as a result of earthquake.

Table 17							
	Extent of Damages to Health Sector						
District	No. of	Union	Health Facilities				
	Tehsils	Councils					
	3		Type	Total	Fully	Partially	
					Damaged	Damaged	
			BHU	58	23	7	
			CD	20	7	-	
Mansehra		63	RHC	8	5	2	
		0.5	СН	9	4	2	
			THQH 1 1	1			
		DHQH/Teaching 1 Others* 2	1	1			
			Others*	2	2		
			Total	99	43	11	
Source: ERRA Health Strategy Paper							
*Other health facilities include first aid posts, MCH centres, TB centres etc.							

### ii. **Reconstruction Plan**

Immediately after the earthquake, most of the health facilities were made functional in transitional structures in collaboration with UN and other International Agencies. Earlier, it was planned to reconstruct/ repair 46 permanent facilities by June 2009 in lieu of 59 facilities destroyed in the district. However, after further rationalization by ERRA it has been decided to reconstruct 43 damaged health facilities including construction of EDO (Health) office. All health facilities had been pledged by the NGOs for reconstruction/ repair thereof.

Some facilities have already been completed. As far as the THQ Hospital Balakot is concerned, it is working in the structure built by Paktel. It could be considered as completed hospital because it can function for more than thirty years in the available structure. In addition, two facilities at Gari Habibullah and Attar Shisha have been completed and are serving masses in permanent structures. The office of the EDO (Health) is under construction.









						Table 18
Reconstruction Plan - Health Sector						
Category	Year - 1 2006-2007		Year - 2 2007-2008		Year -3 2008-2009	
	Reconst.	Repair	Reconst.	Repair	Reconst.	Repair
DHQ Hospitals	1					
THQ Hospitals	1		1			
RHC/CH	9	1				
BHU	3	7	15			
Civil Dispensaries					4	
Other HF			2			
Other HO	2					
Total:	16	8	18		4	
Source: ERRA Health Strategy Paper						

Plans are afoot for another 31 facilities including 7 facilities by SDC while the balanced 8 facilities would be taken up by SDC next year after arranging required funds. In case SDC fails to fulfill its commitment, the said facilities would be reconstructed /repaired from ERRA funds.

The Health Sector strategy focuses on restoration of health care infrastructure through rationalized/integrated reconstruction and seismically safe and user friendly health facilities. At the same time, it recommends developing packages of services at different level for efficient service delivery. The quality enhancement through training of professional staff is also included in the plan.

#### 3.5 Water and Sanitation

#### i. **Extent of Damages**

According to the district-wise socio-economic indicators in NWFP for the year 2005, only 64.15% of the population in Mansehra had access to potable/drinking water, while rest of the population availed the outside sources of drinking water. The earthquake destroyed some 735 schemes in the district. The number of public and community owned water supply schemes in need of rehabilitation/reconstruction in District Mansehra has been shown in the following table:

Table 19 Extent of Damages to Water Supply Schemes				
Type No. of U				
Gravity	552			
Pumping/Tube wells	15			
Hand Pump	168			
Total	735			
No. of PHED owned schemes	99			
Number of TMA schemes	636			
Source: Internal Sources of ERRA				

#### **Reconstruction Plan** ii.

Out of the WSS schemes of ERRA, 666 were committed by NGOs while out of 99 schemes of PHED, 44 were being executed by NGOs. NGOs have completed 105 and 10 schemes of TMAs and PHED respectively. In addition, work on 20 schemes had been started by PHED. There were 447 left over schemes; of which 323 belonged to TMA Balakot, and a decision is awaited from ERRA for their inclusion in the strategy.

Water and Sanitation is considered a priority area both by the government and communities. WATSAN programme besides reconstruction of infrastructure includes components for waste management, reconstruction of building, and training of communities in seismic resistant building designs and hygiene as well as capacity building of concerned line departments. For the purpose, proper monitoring and technical assistance is being provided for quality assurance. Details of the reconstruction and its budget are indicated in table 20:

	Table 20 Water and Sanitation Reconstruction Plan and Budget					
S. No.	Item	Description	Estimated Budget (Million Rs.)			
1	Rehabilitation/Reconstruction of WSS / Infrastructure	735 damaged/destroyed schemes (228 in TMA Mansehra, 228 in TMA Balakot, 180 in TMA Oghi and 99 PHED Mansehra)	488.89			
2	Rehabilitation/Reconstruction of Sanitation Infrastructure	Drainage, street pavements and public toilets. 56 schemes (8 in TMA Mansehra, 35	48.14			

		in TMA Balakot and 13 in TMA Oghi)	
3	Solid Waste Management	Design of solid waste management system, design/development of landfill site and provision of necessary equipment and machinery	0.33
4	Rehabilitation/Reconstruction of Buildings	Rehabilitation/Reconstruction of office/residential buildings	5.16
5	Water quality monitoring and management	Water quality monitoring and chlorination + water quality monitoring lab (PHED Mansehra)	18.82
6	Community Mobilization / Hygiene Promotion	Workshops, Meetings, Community Sessions, Promotional Material	15.84
7	Project/Contract Staff Salaries	WatSan Advisor (1 no), Assistant Engineer (4 nos.), Community Development Officer (1 no), Sub - Engineers (9 nos.), Computer Operator (3 nos.) and Drivers (8 nos)	15.73
8	Vehicles	4WD Single Cabin Pick-up (8 nos) + 1 Double Cab	15.60
9	Equipment and Material	Water Quality Monitoring Kits, Computers, Printers, Office Furniture, Fax Machine, Photostat machine, Welding Plant with Generator	4.00
10	Consultancies / TA	Technical Assistance for detailed assessments, earthquake resistant designing and supervision for quality assurance	4.00
11	Training	Training on design and construction for earthquake resistant watsan infrastructure, project management, community mobilization/hygiene promotion, operation and maintenance	1.00
12	Outstation Travel	Lump sum	1.08
13	POL	For project vehicles	3.78
14	Operations and Maintenance	O&M of project vehicles/equipment	1.62
15	Contingencies	Lump sum	14.70
	Total (Million Rs.)		671.37
	Total (Million US \$)		11.19

### 3.6 **Governance (Administrative Infrastructure)**

## **Extent of Damages**

The administrative set-up in the district was severely disrupted due to loss of office and residential accommodations of relevant functionaries as over 140 buildings were destroyed in earthquake. As many as 91 buildings were fully destroyed while 51 buildings were partially damaged in the district. Tehsil-wise information on destruction of governance buildings is as follows:

Table 21 Extent of Damages to Governance Sector						
Tehsil	Completely Partially Total Damaged Destroyed					
Balakot	46	1	47			
Mansehra	35	44	79			
Oghi	10	06	16			
Total	91	51	142			
Source: Internal Sources of	of DRU, Mansehra	a				

#### Reconstruction Plan ii.

The basic thrust of the reconstruction strategy for Governance Sector is to restore the buildings to the pre-earthquake level and also improve the governance system in the affected district including provision of logistic support and capacity building of the administration personnel. The overall financial budgeting for governance buildings in Mansehra District has been shown in table below:

			Table 22			
Year-Wi	Year-Wise Financial Plan-Governance Sector					
2006-2007	2007-2008	2008-2009	Total in Rs.million			
148.0021m	224.2456m	76.24349m	448.4912			
33%	50%	17%	100%			
Source: Internal S	ources of ERRA -	- Governance Strat	egy			

Reconstruction/repair of 47 buildings has been taken up during 2006-07 out of ERRA fund. Required projects/schemes have been approved. Reconstruction of the balance buildings is being phased out over next two years. Tehsil-wise reconstruction plan of governance buildings is shown in the following table:

Table 23 Tehsil-Wise Reconstruction Plan of Governance Buildings						
Tehsil	Total 2006-07 2007-08 2008-09					
	No.					
Balakot	47	8	20	19		
Mansehra	79	34	25	20		
Oghi	16	5	6	5		
Total	142	47	51	44		
Source: Internal Sources of DRU, Mansehra						

The reconstruction of government buildings has been rationalized to make them function more efficiently and accessible for public convenience. Previously, district government offices were scattered all over the area but now with the introduction of the idea of a District Complex, all administrative and public services will be put under one roof. The reconstruction of all major governance related infrastructure is being covered through ERRA fund. As per ERRA instructions, 47 buildings are planned to be reconstructed



during 2006-07. The balance 95 buildings would be taken up for reconstruction during next two years.

In order to help restore functioning of law and order machinery, reconstruction and repair of governance related buildings have been taken up on top priority basis. Most of the projects consisting of governance buildings were approved by the District Reconstruction Advisory Committee (DRAC) as early as in August, 2006. Implementation of reconstruction/restoration of Governance buildings have been summarized in the following table:

Table 24 Tehsil-Wise Work Status of Governance Buildings						
Tehsil	Tendere O7 Process Balance Tendere					
Balakot	5	5	0	5		
Mansehra	35	32	3	32		
Oghi	8	7	1	7		
Total	47	*43	4	43		

Source: Internal Sources of DRU, Mansehra

\*Four facilities yet to be taken up include (a) District Secretariat, (b) Judges residences, (c) Building of TMA Mansehra and (d) Building of TMA Oghi. For projects referred to at (a) and (b) ERRA has been requested to include in their strategy while for schemes cited at (c) and (d) PC-Is of projects are awaited from the Line Departments.

## 3.7 Power (Electricity)

### i. Extent of Damages

Due to the earthquake, break down of power occurred in Balakot town and the surrounding areas as well as in the Siran Valley. Balakot and the surrounding areas were cut off from the National Grid Station. Major losses as reported by the Deputy Manager, PESCO, Mansehra were as under:

- a. 33 KV Kaghan Line (10 KM)
- b. 11 KV Balakot Feeder (25 KM)
- c. Trasmissin Line from Balakot to Hangrai (30 KM)
- d. 11 KV Gari Habibullah feeder (06 KM)

In addition to death of a Lineman, loss of 11 KV transmission equipment, as stated by the PESCO, is given in the following table:

Table 25							
	Extent of Damages to Power Sector						
S. No.	Specification	Equipment/G	rid Loss (N	lo.)			
		Gari Habibullah	Balakot	Total			
1	200 KVA	-	10	10			
2	100 KVA	02	22	24			
3	50 KVA	03	15	18			
4 25 KVA 01 05 06							
Total 06 52 58							
Source: D	eputy Manager PES	CO, Mansehra		·			

#### **Reconstruction Plan** ii.

PESCO has full responsibility for electricity distribution in the affected districts of NWFP (Abbottabad, Mansehra, Battagram, Kohistan and Shangla). It manages both the STG and distribution (11 KV and 0.44 KV) networks, provides consumer connections, and handles billing collection and other operational matters. Prior the earthquake, the average monthly demand for electricity in the two circles of PESCO (Abbottabad and Mansehra) was about 48 million KWh.

The electricity was restored to the affected areas including various camps within two days after the earthquake. However, the replacement of heavy equipment and transmission lines is in progress and would be completed by June 2008. For reconstruction of damaged facilities, procurement of necessary equipments (high and low voltage lines, transformers, grid station equipment, tools and vehicles) is being made to restore supply of power to pre-disaster level. Funding for power sector is committed by the Asian Development Bank (ADB) and the Japan Bank for International Cooperation (JBIC).

Fina	Table 26 Financial Phasing of Electric Power Distribution Reconstruction and						
	Rehabilitation Plan						
S.No.	Item Description	Cost (in Million Rs.)					
1	132KV Transmission Line Material	-					
2	132KV Grid Station/Transmission Line Equipment	25.000					
3	Sub Stations Buildings (Non Residential)	11.640					
4	Sub Stations Buildings (Residential)	10.450					
5	PESCO Buildings (Non Residential)	17.181					
6	PESCO Buildings (Residential)	36.308					
7	H.T and L.T Structures	23.000					
8	Accessories for H.T/L.T Lines	11.500					
9	H.T and L.T Conductors	25.000					
10	Distribution Transformers	26.000					
11	Sub-services & Bulk Supply Connections	02.500					
12	Meters for Connections	03.000					
13	Testing Equipments & Line T&P	10.000					
14	Installations Charges	26.406					
	Total 239.270						
Source:	Deputy Manger PESCO, Mansehra						

#### 3.8 **Transport Sector**

### **Extent of Damages**

Severe damages were recorded in case of National Highways i.e. MNJ road. In addition, damage to other major roads was also colossal. It is felt that restoration of road network would take longer time than 3 years. NHA is also striving to restore 65 km in respect of Basian Balakot Narran (N15) road in the district as the same is being disrupted often by slides. A programme spread over 30 months for reconstruction of damaged parts of N-15 has been drawn. Reconstruction of the said road would start from 2007-08 and is expected to be completed by December, 2009.



### ii. **Reconstruction Plan**

Reconstruction programme by the district Government for 2006-07 is given in the following table:

	Reconstr	uction Plan of	Roads by	the District (	Government	Table 27
Dept.	Strateg	y Schemes	First Year Plan		Balance	
	Roads	Bridges	Road	Bridges	Roads	Bridges
W&S	151 (1478.25 km)	24 (1556.2 meter)	76 (744 km)	20 (1083 meter)	75 (734 Km)	4 (473.2 meters)
TMA, Balakot	23 (81.5 km)	3 (small bridges)	15 (33.5 km)	0 (suspension /culverts)	8 (48 Km)	3 (smal bridges)
TMA, Mansehra	14 (19.25 km)	7 (suspension bridges/ culverts)	9 (19.75 km)	0 (suspension)	5 (6.9 Km)	7 (Suspension bridges/culve ts)
TMA, Oghi	145 (371.2 km)	6 (suspension bridges/ culverts)	65 (32 km)	-	80 (204.8 Km)	6 (Suspension bridges/culve ts)
Total	333 (1950.2 km)	40	229 (1527.75 km)	35	168 (993.7 Km)	20 (473.2 meters)



#### 3.9 **Telecommunication**

#### i. **Extent of Damages**

Pakistan Telecommunication Company Limited (PTCL) is the main service provider in five earthquake affected districts of the NWFP. According to its survey, 16 exchanges of PTCL were completely destroyed, 37 were partially damaged and boundary walls worth of Rs. 15.480 million were destroyed/damaged due to the earthquake. The total loss calculated by the PTCL is around Rs. 45.300 million.

#### ii. Reconstruction Plan

Being a profit oriented entity, PTCL is going to rehabilitate the services from its own resources. Despite serious damages to the telecom network, immediate steps were taken to restore the communication to ensure uninterrupted operation of remaining telecommunication systems. Though the telecommunication infrastructure got severely damaged due to the earthquake, it was restored on urgent basis but most of the restoration was of temporary nature. In order to turn challenge of the natural disaster into an opportunity the Divisional Engineer, PTCL Mansehra, had forwarded requirements of the district to concerned authorities for replacement/repair of all damaged equipments and replenish stores by end of financial year 2007-08.

#### 3.10 **Social Protection**

### **Extent of Damages**

The victims of the disaster were mainly from vulnerable groups, living in comparatively inaccessible mountain areas with lower levels of income and service provision as compared to the national average. Further, population and social structures of the earthquake hit areas have been seriously affected by a large number of human deaths; adversely affecting the well-being of vulnerable groups i.e. women (including widows and single headed households), children (including separated, unaccompanied and orphaned), elderly (both women and men) and the disabled.

Based on the 1998 District Census Report, there were approximately 10,000 orphans by both parents in the district. According to projections from the Camp Survey conducted by the Population Council, the earthquake has caused 1,700 full orphans, 17,800 orphans by father and 21,440 orphans by mother. Of those, 497 children are in institutionalized care (359 in Aashiana and 138 in SOS villages). However, as part of the return process, numerous families who had initially spontaneously fostered children from their deceased relatives have at the time of leaving camps resorted to handing them over to institutional care. In addition the survey registered a total number of 5,388 widows in the camps, out of which 768 lost their husbands due to earthquake, while 4,620 were widowed before the earthquake. In addition, a substantial number of widows were accommodated in the communities before the earthquake who somehow managed to sustain a livelihood.

According to the 1998 Census, approximately 1.6 percent of the population has some kind of disability, which constituted 18,448 disabled persons in Mansehra District. Of the total disabled persons, 66 percent were living in rural areas; 28 percent were literate; and 14 percent were working to earn their livelihood.

As a consequence of the earthquake many elderly have been left without family support though their number could not be determined. Those who live with female-headed



households face obvious vulnerability, as do those who live with poor extended families. The total number of vulnerable elderly registered in the Camp Survey was 8,393 persons; of which 495 were registered as having suffered injuries and disability.

### ii. Reconstruction Plan

In these circumstances ERRA had recruited a number of Coordinators for carrying out required social protection activities for the said destitute. A number of NGOs came to rescue the needy as well. A list of NGOs rendering help in reconstruction and rehabilitation efforts is attached (Please see Annex C).

### 3.11 Environment

### i. Extent of Damages

The environment sector also faced damages. As many as 137 environmental facilities including buildings were damaged by the disaster and subsequent jolts and slides. The statistics of damaged facilities has been shown in the following table:

Table 28					
Exte	nt of Damages to E	nvironment Sector			
Depts.	N	umber of buildings			
	Completely	Partially Damaged	Total		
	Damaged				
Kaghan Forest Division (KFD)	50	15	65		
Fisheries	03	01	04		
Siran Forest Division	13	27	40		
Agror Tanawal Forest Division	18	01	19		
Kunhar Watershed Division	04	01	05		
Wildlife Division	03	01	04		
Total Buildings	91	46	137		
Reforestation in KFD	0	1	1		
Reforestation in SFD	0	1	1		
Reforestation in ATFD	0	1	1		
Source: Internal Sources of	DRU, Mansehra				

### ii. Reconstruction Plan:

Projects have been approved for reconstruction of physical infrastructure in terms of 63 offices and residential buildings. Plans are afoot to restore pre-earthquake level of fisheries, forests and wildlife facilities in the shortest possible time span. Three projects for reforestation activities have also been approved to restore forest assets to their pre-earthquake level. Number of schemes approved for restoration of physical infrastructure and green sector are shown in the following table:

Table 29 Environment Sector Reconstruction Plan with Cost						
Depts.	PC-1 Approved for three years (ERRA Fund 2006-09)	Cost				
Kaghan Forest Division	65	109.630				
Fisheries	04	27.228				
Siran Forest Division	40	97.396				
Agror Tanawal Forest Division	19	24.726				
Kunhar Watershed Division	05	26.395				
Total Buildings	133	285.375				
Reforestation in KFD	1	92.647				
Reforestation in SFD	1	89.452				
Reforestation in ATFD	1	45.312				
Source: Internal Sources of DRU, Mansehra						

#### 3.12 **Tourism and Industry**

#### i. **Extent of Damages**

Tourism and private business have suffered tremendous losses due to the earthquake. Number of small hotels and tourist lodges had been reported destroyed as per the survey conducted by ERRA in June 2006. Rebuilding of those facilities would be, primarily the responsibility of owners whose livelihoods depends on income coming from tourism. The district with its scenic beauty had a bustling tourism business, particularly during the summer season. Besides the physical structures, the allied services in the tourism sector have also suffered losses. The industry is an employer of unskilled and semi-skilled workers in elementary hospitality trades. Some 9% work force is associated with wholesale and retail trade working at restaurants and hotels.

### ii. Reconstruction Plan

District Manshera has great potential for tourism because of its scenic beauty. It is expected that tourism will start flourishing in Kaghan Valley as usual provided Mansehra Naran road (N-15) remains open. For the purpose FWO has been tasked by the National Highway Authority to restore the said road to its pre-earthquake level.



# **Annexes**

- A. Annual Work Plan; List of Projects/Schemes
- B. List of Union Councils
- C. Key Responsible Agencies and contacts in the District
- D. Map of Mansehra District

PACKAGE	SCH	TEHSIL	LOCAL	LOCAL	FOREN	COMP DATE		
			COST	ALLOC	ALLOC			
	Education							
2	GPS Banjo	Balakot	7.882	7.882	0.000	6/30/2008		
	GPS Sever	Balakot	6.340		0.000			
	GPS Bela Paras	Balakot	6.340		0.000			
	GGPS Ban	Balakot	6.340		0.000	6/30/2008		
	GGPS Beghra	Balakot	6.340		0.000	6/30/2008		
	GPS Jiggan	Balakot	10.083		0.000	6/30/2008		
	GPS Pumlihara	Balakot	7.882	7.882	0.000	6/30/2008		
	GPS Khaith Sarash	Balakot	7.882	7.882	0.000	6/30/2008		
	GPS Mandi	Balakot	7.882		0.000	6/30/2008		
	GGPS Bela Bagar	Balakot	4.642	4.642	0.000	6/30/2008		
	GGPS Khaith Serash	Balakot	4.634		0.000	6/30/2008		
	GPS Mittikot	Balakot	7.882	7.882	0.000	6/30/2008		
	GPS Boli	Balakot	6.340		0.000	6/30/2008		
	GGPS Balayani	Balakot	6.340		0.000	6/30/2008		
	GPS Sobrian	Balakot	7.882		0.000	6/30/2008		
	GPS Tangri	Balakot	6.340	6.340	0.000	6/30/2008		
	GPS Kanoch	Balakot	4.634		0.000	6/30/2008		
	GPS Kanshian Bala	Balakot	6.340		0.000	6/30/2008		
	GMS Nakot	Balakot	6.300		0.000	6/30/2008		
	GGPS Garlat Payeen		4.642		0.000	6/30/2008		
	GGPS Ganat Payeen	Balakot	4.642					
	1	Balakot	1.913		0.000	6/30/2008 6/30/2008		
	GGPS Bajmohri GMS Jabri Kalish	Balakot	5.515		0.000	6/30/2008		
		Balakot						
	GPS Kalish	Balakot	8.199		0.000	6/30/2008		
	GPS Jabri Kalish GPS Kummi	Balakot	4.712	4.712	0.000	6/30/2008		
		Balakot	2.997	2.997	0.000	6/30/2008		
	GGHS Talhatta	Balakot	20.813	20.813	0.000	6/30/2008		
	GGMS Hassari	Balakot	3.284		0.000	6/30/2008		
	GMS Batora	Balakot	5.515		0.000	6/30/2008		
	GPS Sarwai	Balakot	4.712		0.000	6/30/2008		
	GPS Norsum	Balakot	4.712		0.000	6/30/2008		
4	GPS Baggah	Balakot	4.712		0.000	6/30/2008		
	GPS Bhangian	Balakot	7.882		0.000	6/30/2008		
	GPS Sangar	Balakot	6.340					
	GPS Guddi	Balakot	6.340		0.000			
	GGPS Bhangian	Balakot	6.340		0.000	<u> </u>		
	GGPS Sangar	Balakot	4.634		0.000	ļ		
	GGMS Ghanool	Balakot	6.300			<u> </u>		
	GMS Kappi Gali	Balakot	8.997		0.000			
	GPS Shangrian	Balakot	6.340		0.000			
	GPS Nakkian Paras	Balakot	6.340		0.000			
	GPS Batta Kundi	Balakot	10.083					
	GPS Naran	Balakot	7.882		0.000			
	GPS Phagal	Balakot	6.340		0.000			
	GPS Khannian	Balakot	6.340		0.000			
6	GGPS Khannian	Balakot	6.340	6.340	0.000	6/30/2008		

PACKAGE	SCH	TEHSIL	LOCAL	LOCAL	FOREN	COMP DATE
			COST	ALLOC	ALLOC	
	GMS Phagal	Balakot	8.997	8.997	0.000	6/30/2008
	GPS Baila Manoor	Balakot	7.882	7.882	0.000	6/30/2008
	GPS Seri Manoor Bala	Balakot	7.882	7.882	0.000	6/30/2008
	GPS Badalgran	Balakot	7.882	7.882	0.000	6/30/2008
	GGPS Bela Jareed	Balakot	7.882	7.882	0.000	6/30/2008
	GGPS Shalai Jareed	Balakot	6.340	6.340	0.000	6/30/2008
	GHS Mohandri	Balakot	20.370	20.370	0.000	6/30/2008
	GPS Roh	Balakot	10.083		0.000	6/30/2008
	GPS Shamori	Balakot	7.882	7.882	0.000	6/30/2008
	GGPS Baggal Char	Balakot	4.642	4.642	0.000	6/30/2008
	GPS Karnol	Balakot	7.882	7.882	0.000	6/30/2008
	GPS Banni Karnol	Balakot	6.340	6.340	0.000	6/30/2008
	GGCMS Kulharty Gharbi	Mansehra	6.340	6.340	0.000	6/30/2008
	GPS Baffa Khurd	Mansehra	10.083	10.083	0.000	6/30/2008
	GPS Dhodial	Mansehra	7.882	7.882	0.000	6/30/2008
	GMS Dhodial	Mansehra	6.300	6.300	0.000	6/30/2008
	GGHS Gandhian	Mansehra	20.370		0.000	6/30/2008
	GHS Gandhian	Mansehra	20.370	20.370	0.000	6/30/2008
	GPS Lung	Mansehra	6.340	6.340	0.000	6/30/2008
	GHS Shinkiari	Mansehra	20.370	20.370	0.000	6/30/2008
	GPS Chandwal	Mansehra	7.882	7.882	0.000	6/30/2008
	GPS Tanda	Mansehra	4.882	4.882	0.000	6/30/2008
	GGMS Tanda	Mansehra	6.300	6.300	0.000	6/30/2008
	GPS Nakholi	Mansehra	5.090	4.340	0.000	6/30/2009
	GPS Tatha	Mansehra	4.017	3.403	0.000	6/30/2009
	GGPS Nakholi	Mansehra	5.090	4.475	0.000	6/30/2009
	GGMS Malakan	Mansehra	3.284	3.284	0.000	6/30/2008
	GPS Hilkot Saydan	Mansehra	6.226	5.476	0.000	6/30/2009
	GGPS Kund Bala	Mansehra	2.459	2.459	0.000	6/30/2008
	GMS Sathan Gali	Mansehra	3.284	3.284	0.000	6/30/2008
	GPS Jalgali	Mansehra	7.882	7.882	0.000	6/30/2008
	GHS Jalgali	Mansehra	16.436	16.436	0.000	6/30/2008
	GHSS Battal	Mansehra	24.387	24.387	0.000	6/30/2008
	GHS Kotli Bala	Mansehra	20.370		0.000	6/30/2008
	GHS Chinarkot	Mansehra	16.436	16.436	0.000	6/30/2008
	GGPS Lami	Mansehra	4.634	4.634	0.000	6/30/2008
	GPS Sharota Toot	Mansehra	6.439	6.439	0.000	6/30/2008
	GPS Chinarkot	Mansehra	6.340	6.340	0.000	6/30/2008
	GMS Ichrian	Mansehra	8.997	8.997	0.000	
	GMS Devli	Mansehra	3.284	3.284	0.000	6/30/2008
	GPS Devli	Mansehra	4.712	4.712	0.000	6/30/2008
	GPS Kanchajri	Mansehra	2.297	2.297	0.000	6/30/2008
	GPS Mathal	Mansehra	8.199	8.199	0.000	6/30/2008
	GPS Kayyan	Mansehra	2.997	2.997	0.000	6/30/2008
	GGMS Jabbori	Mansehra	3.284	3.284	0.000	6/30/2008
	GGPS Chela Bagh	Mansehra	2.455	2.455	0.000	6/30/2008
	GGPS Harria Panjool	Mansehra	2.455	2.455	0.000	6/30/2008
	GGPS Panjool	Mansehra	2.997	2.997	0.000	6/30/2008
	GMS Sachan Kalan	Mansehra	3.284	3.284	0.000	6/30/2008
	GGPS Bhogarmang	Mansehra	7.882	7.882	0.000	6/30/2008
	GPS Sulbandi	Mansehra	10.083			
12	GPS Basala	Mansehra	6.439	6.439	0.000	6/30/2008

PACKAGE	SCH	TEHSIL	LOCAL	LOCAL	FOREN	COMP DATE
			COST	ALLOC	ALLOC	
12	GMS Bhogarmang	Mansehra	6.300	6.300	0.000	6/30/2008
12	GHS Bakki	Mansehra	16.436	16.436	0.000	6/30/2008
	GPS Rathi	Mansehra	6.340	6.340	0.000	6/30/2008
12	GPS Sum	Mansehra	7.882	7.882	0.000	6/30/2008
12	GPS Koligah	Mansehra	7.882	7.882	0.000	6/30/2008
12	GGPS Chor Banda	Mansehra	4.634	4.634	0.000	6/30/2008
12	GMS Tumbah	Mansehra	8.997	8.997	0.000	6/30/2008
	GHS Dharyal	Mansehra	20.370	20.370	0.000	6/30/2008
	GHS Sum	Mansehra	16.436	16.436	0.000	6/30/2008
	GPS Abbas Banda	Oghi	7.882	7.882	0.000	6/30/2008
	GMS Chalundrian	Oghi	6.300	6.300	0.000	6/30/2008
	GMS Kathai	Oghi	6.300	6.300	0.000	6/30/2008
13	GPS Kathia	Oghi	6.340	6.340	0.000	6/30/2008
	GPS Malookra	Oghi	12.507	12.507	0.000	6/30/2008
	GPS Shamdhara	Oghi	7.882	7.882	0.000	6/30/2008
	GPS Kolika	Oghi	10.083		0.000	6/30/2008
	GPS Bailian	Oghi	10.083		0.000	6/30/2008
	GPS Dilbori	Oghi	12.507	12.507	0.000	6/30/2008
	GHS Dilbori	Oghi	20.370		0.000	6/30/2008
	GGPS Ghanian	Oghi	6.340		0.000	6/30/2008
	GGHSS Oghi	Oghi	30.210		0.000	6/30/2008
	GGPS Bandi Sadiq	Oghi	6.376		0.000	6/30/2008
	GGPS Oghi	Oghi	12.417	12.417	0.000	6/30/2008
	GGPS Shamdhara	Oghi	10.083		0.000	6/30/2008
	GPS Oghi	Oghi	10.083	10.083	0.000	6/30/2008
14	GHS Oghi	Oghi	20.370	20.370	0.000	6/30/2008
14	GGMS Bandi Sadiq	Oghi	6.300	6.300	0.000	6/30/2008
	GMS Arbora	Oghi	8.997	8.997	0.000	6/30/2008
	GGPS Lambi Dheri	Mansehra	6.340	6.340	0.000	6/30/2008
	GPS Kotkay	Mansehra	10.083	10.083	0.000	6/30/2008
	GGPS Madwana	Mansehra	6.340	6.340	0.000	6/30/2008
	GPS Pairan	Mansehra	7.882	7.882	0.000	6/30/2008
	GPS Chear	Mansehra	6.340	6.340	0.000	6/30/2008
	GMS Parian	Mansehra	8.997	8.997	0.000	6/30/2008
	GGPS Chatta Batta	Mansehra	6.340	6.340	0.000	6/30/2008
	GPS Hathi Maira	Mansehra	7.882	7.882	0.000	6/30/2008
	GGPS Mera Hajam	Mansehra	6.340		•	ļ
	GPS Thakar Mara	Mansehra	6.340	-	0.000	
	GPS Phulra	Mansehra	7.882		0.000	
	GPS Mund Gran	Mansehra	6.340		0.000	
	GGPS Kalwal	Mansehra	6.340			
	GPS Trappi	Mansehra	6.340		0.000	
	GPS Deval	Oghi	6.340		0.000	
	GPS Hari Maira	Mansehra	6.340		0.000	
	GGPS Neelor	Mansehra	6.340		0.000	
	GPS Tember Khola	Mansehra	6.340	6.340	0.000	6/30/2008
	GGPS Maira Shahwali	Mansehra	6.340		0.000	6/30/2008
	GPS Malik Pur	Mansehra	7.882		0.000	
	GGPS Murad Pur	Mansehra	6.340		0.000	<u> </u>
	GGPS Malik Pur	Mansehra	6.340		0.000	·
	GGPS Afzal Abad	Mansehra	7.882	7.882	0.000	6/30/2008
18	GPS Chirikot	Mansehra	6.340	6.340	0.000	6/30/2008

PACKAGE	SCH	TEHSIL	LOCAL	LOCAL	FOREN	COMP DATE
			COST	ALLOC	ALLOC	
18	GPS Nakot	Mansehra	7.882	7.882	0.000	6/30/2008
	GGPS Mansehra No. 1	Mansehra	12.330	12.330	0.000	6/30/2008
	GGPS Jabri	Mansehra	9.585	9.585	0.000	6/30/2008
	GGHS Mansehra No. 1	Mansehra	28.190	28.190	0.000	6/30/2008
	GGPS Dab No. 1	Mansehra	5.626	5.626	0.000	6/30/2008
19	GPS Darra	Mansehra	7.212	7.212	0.000	6/30/2008
19	GMS Jabri	Mansehra	6.944	6.944	0.000	6/30/2008
19	GGMS Mansehra	Mansehra	6.944	6.944	0.000	6/30/2008
19	GPS Jabri Mansehra	Mansehra	7.212	7.212	0.000	6/30/2008
20	GGPS Ghazi Kot	Mansehra	6.340	6.340	0.000	6/30/2008
20	GPS Chambora	Mansehra	7.882	7.882	0.000	6/30/2008
20	GGHS Datta	Mansehra	19.641	19.641	0.000	6/30/2008
20	GHS Datta	Mansehra	19.641	19.641	0.000	6/30/2008
21	GGMS Ogra	Mansehra	6.219	6.219	0.000	6/30/2008
	GPS Potha	Mansehra	7.882	7.882	0.000	6/30/2008
21	GPS Balhag Payeen	Mansehra	6.340	6.340	0.000	6/30/2008
22	GGPS Darbani	Oghi	6.340	6.340	0.000	6/30/2008
22	GGPS Gangut	Oghi	6.340	6.340	0.000	6/30/2008
	GHS Garhi Hassan Zai	Oghi	16.060	16.060	0.000	6/30/2008
	GMS Gawandla Mada Khel	Oghi	6.219	6.219	0.000	6/30/2008
	GPS Baddar Mada Khel	Oghi	6.340	6.340	0.000	6/30/2008
22	GPS Maira Akazai	Oghi	7.882	7.882	0.000	6/30/2008
	GPS Ghamian Seri	Oghi	7.882	7.882	0.000	6/30/2008
	GPS Bandi Prow	Oghi	6.340	6.340	0.000	6/30/2008
	GPS Kajla	Oghi	7.882	7.882	0.000	6/30/2008
23	GGPS Serigoria	Oghi	4.642	4.642	0.000	6/30/2008
	Govt Commerce College					
1	Mansehra	Mansehra	46.770	46.770	0.000	6/30/2008
	Government College for Boys					
1B	Oghi	Oghi	22.750	22.750	0.000	6/30/2008
	Govt. Degree College Lassan					
1B	Nawab	Mansehra	21.460	21.460	0.000	
	GPS KULHARAY NORTH	MANSEHRA	5.694	5.694	0.000	6/30/2008
	GGPS BAFFA BATAGRAM	MANSEHRA	5.694	5.694	0.000	6/30/2008
	GPS DAMBRA EID GAH	MANSEHRA	6.602	6.602	0.000	6/30/2008
	GPS PANO DHERI	MANSEHRA	8.803			
	GPS KULHARAY WEST	MANSEHRA	5.694		0.000	
	GPS BAFFA MERA # 2	MANSEHRA	8.803	8.803	0.000	
	GPS BAFFA KALAN	MANSEHRA	8.803	8.803	0.000	6/30/2008
	GGPS JABA KHANI ZAMAN	MANSEHRA	5.694	5.694	0.000	6/30/2008
	GPS BANDA TATAR	MANSEHRA	5.694	5.694	0.000	6/30/2008
	GPS DOTAR	MANSEHRA	6.602	6.602	0.000	6/30/2008
	GPS DHAG DANA	MANSEHRA	5.694	5.694	0.000	6/30/2008
	GPS PUCHAR MAIRA	MANSEHRA	5.694	5.694	0.000	
	GGPS CHOWKI	MANSEHRA	5.694	5.694	0.000	6/30/2008
	GGPS MERA BABRAL	MANSEHRA	6.602	6.602	0.000	6/30/2008
	GPS PANIALI	MANSEHRA	5.694	5.694	0.000	6/30/2008
	GPS JABA GIDDER PUR	MANSEHRA	5.694	5.694	0.000	6/30/2008
	GGHS TRANGRI BALA	MANSEHRA	20.813	20.813	0.000	6/30/2008
	GGPS SABIR SHAH	MANSEHRA	5.694	5.694	0.000	6/30/2008
	GGPS TANAWAL BANDA	MANSEHRA	5.694	5.694	0.000	6/30/2008
29	GPS TAJAL	MANSEHRA	6.602	6.602	0.000	6/30/2008

PACKAGE	SCH	TEHSIL	LOCAL	LOCAL	FOREN	COMP DATE
			COST	ALLOC	ALLOC	
30	GPS TARANGRI PAYEEN	MANSEHRA	6.602	6.602	0.000	6/30/2008
	GPS GULI BAGH NO2	MANSEHRA	5.694		0.000	
	GGPS SOKAR	MANSEHRA	5.694		0.000	
	GPS BELA TRANGRI	MANSEHRA	5.694		0.000	
	GPS DULLA MERA	MANSEHRA	8.803		0.000	6/30/2008
	GGPS BELA BADAN	MANSEHRA	5.694		0.000	6/30/2008
	GGHS DHODIAL	MANSEHRA	30.210		0.000	6/30/2008
	GPS BAGH	MANSEHRA	5.694		0.000	6/30/2008
	GGPS SHATAY	MANSEHRA	5.694		0.000	6/30/2008
	GGPS HARI NAKKA	MANSEHRA	5.694		0.000	6/30/2008
	GPS GHAFOOR JABRI	MANSEHRA	5.694		0.000	6/30/2008
	GGPS PANIALI	MANSEHRA	5.694		0.000	6/30/2008
	GPS SINJYLYALLA	MANSEHRA	6.602		0.000	6/30/2008
	GPS THANDA	MANSEHRA	5.694		0.000	6/30/2008
	GPS PHALKOTE	MANSEHRA	5.694		0.000	
	GPS GALLIAN	MANSEHRA	5.694		0.000	6/30/2008
	GPS MURAT MERA	MANSEHRA	5.694		0.000	6/30/2008
	GGPS KHALLIAN ARRIAN	MANSEHRA	5.694		0.000	6/30/2008
	GPS BANDI KAINTH	MANSEHRA	6.602	6.602	0.000	6/30/2008
	GGPS GUJAR GALI	MANSEHRA	5.694		0.000	6/30/2008
	GPS BAMNALA	MANSEHRA	5.694		0.000	6/30/2008
	GPS KOTLA DARWAZA	MANSEHRA	6.602	6.602	0.000	6/30/2008
	GPS MIANA GALI	MANSEHRA	5.694		0.000	6/30/2008
	GPS CHEENA GHAZIKOT	MANSEHRA	5.694		0.000	6/30/2008
	GGPS MANAWAL	MANSEHRA	5.694		0.000	6/30/2008
	GHS PHULRA	MANSEHRA	6.602	6.602	0.000	6/30/2008
	GPS AHL SERI	MANSEHRA	5.694	5.694	0.000	6/30/2008
	GHS PALSALA	MANSEHRA	16.436		0.000	6/30/2008
39	GPS HAL JUDAL	MANSEHRA	5.694	5.694	0.000	6/30/2008
40	GHS LASSAN NAWAB	MANSEHRA	20.813	20.813	0.000	6/30/2008
40	GPS HAL KALOO	MANSEHRA	5.694		0.000	6/30/2008
41	GGPS PALSALA	MANSEHRA	5.694	5.694	0.000	6/30/2008
41	GGPS JAS GRAN PAYEEN	MANSEHRA	6.974	6.974	0.000	6/30/2008
42	GGPS KHAWARI	MANSEHRA	5.694	5.694	0.000	6/30/2008
42	GPS MOHAYAN	MANSEHRA	5.694	5.694	0.000	6/30/2008
42	GGPS MANGWAL	MANSEHRA	5.694	5.694	0.000	6/30/2008
42	GPS BANDI MORE BAFFA	MANSEHRA	5.694	5.694	0.000	6/30/2008
42	GPS KARER	MANSEHRA	5.694	5.694	0.000	6/30/2008
43	GHS TRAPPI	MANSEHRA	16.436	16.436	0.000	6/30/2008
	GPS PANGORI	MANSEHRA	5.694	5.694	0.000	6/30/2008
44	GPS DARRA	MANSEHRA	5.694	5.694	0.000	6/30/2008
44	GPS SAHAIKI BALA	MANSEHRA	5.694	5.694	0.000	6/30/2008
	GPS SHAROTA	MANSEHRA	5.694		0.000	6/30/2008
	GGPS THALIAN BATTAL	MANSEHRA	5.694		0.000	
	GPS JAGORI	MANSEHRA	5.694	5.694	0.000	6/30/2008
	GPS KARMANG BALA	MANSEHRA	5.694		0.000	
	GGCMS SHANG RATTA	MANSEHRA	6.974	6.974	0.000	
	GPS KHALA BUT	MANSEHRA	5.694		0.000	6/30/2008
	GPS BAI PAYEEN	MANSEHRA	6.602	6.602	0.000	6/30/2008
·	GPS KUND TERLA	MANSEHRA	5.694		0.000	6/30/2008
	GGPS KOTLI BALA	MANSEHRA	5.694		0.000	6/30/2008
	GPS PATTIAN	MANSEHRA	5.694		0.000	6/30/2008
T/	10.01/11/11	100 0 TOLINOT	0.007	J.007	0.000	5,55,2550

PACKAGE	SCH	TEHSIL	LOCAL	LOCAL	FOREN	COMP DATE
			COST	ALLOC	ALLOC	
48	GGPS ICHRAIN	MANSEHRA	8.803	8.803	0.000	6/30/2008
48	GPS CHAPRA BALA	MANSEHRA	5.694	5.694	0.000	6/30/2008
48	GPS BADROCHA	MANSEHRA	5.694	5.694	0.000	6/30/2008
49	GGPS CHAPERA BALA	MANSEHRA	6.974	6.974	0.000	6/30/2008
49	GGPS BATKHOI	MANSEHRA	6.974	6.974	0.000	6/30/2008
	GPS KANDLA	MANSEHRA	5.694		0.000	6/30/2008
50	GGPS KOLIAN	MANSEHRA	5.694	5.694	0.000	6/30/2008
50	GGPS RATHERA PAYEEN	MANSEHRA	5.694		0.000	6/30/2008
	GPS RANJA	MANSEHRA	6.602	6.602	0.000	6/30/2008
	GPS KANDI	MANSEHRA	5.694		0.000	6/30/2008
	GPS NAKKA SHERHA	MANSEHRA	5.694	5.694	0.000	6/30/2008
	GPS KOTHRI	MANSEHRA	5.694		0.000	6/30/2008
	GGPS BATKARA HASSA	BALAKOT	5.694		0.000	6/30/2008
	GGPS BATSANGRA	BALAKOT	5.694		0.000	6/30/2008
	GPS NAKOT	BALAKOT	5.694		0.000	6/30/2008
	GHS HASSA	BALAKOT	20.813		0.000	6/30/2008
	GGPS NARRAH	BALAKOT	6.602		0.000	6/30/2008
	GPS HASSA	BALAKOT	6.602	6.602	0.000	6/30/2008
	GGPS KANOCH	BALAKOT	5.694		0.000	6/30/2008
	GGPS TANGRI	BALAKOT	5.694		0.000	6/30/2008
	GPS GARLAT	BALAKOT	6.602		0.000	6/30/2008
		+			<del></del>	6/30/2008
	GPS BAT SANGRA	BALAKOT	5.694		0.000	
	GPS KANSHIAN	BALAKOT	5.694		0.000	6/30/2008
	GPS NARRAH	BALAKOT	6.602		0.000	6/30/2008
	GHS BALAKOT	BALAKOT	20.813		0.000	6/30/2008
	GPS BAJMORI	BALAKOT	5.694	5.694	0.000	6/30/2008
	GPS KHANGIRI	BALAKOT	6.602	6.602	0.000	6/30/2008
	GGPS S.MAZULLAH	BALAKOT	5.694	5.694	0.000	6/30/2008
	GPS PATSERI	BALAKOT	5.694		0.000	6/30/2008
	GGPS PATSARI	BALAKOT	6.974	6.974	0.000	6/30/2008
	GPS BATANGI NO1	BALAKOT	5.694		0.000	6/30/2008
	GPS GUL SARI	BALAKOT	5.694		0.000	6/30/2008
	GPS JAB KASHTRA	BALAKOT	5.694		0.000	6/30/2008
	GGPS GULMERA	BALAKOT	5.694		0.000	6/30/2008
	GPS GULMERA	BALAKOT	5.694	5.694	0.000	6/30/2008
	GPS CHAPPRA LOHARA	BALAKOT	5.694		0.000	6/30/2008
	GPS JABLI NO.1	BALAKOT	5.694			-
	GPS SUGDHAR	BALAKOT	6.602	-	0.000	6/30/2008
	GGPS BATORA	BALAKOT	5.694		0.000	6/30/2008
	GGPS HASSARI	BALAKOT	5.694		0.000	6/30/2008
	GPS KASHTRA	BALAKOT	5.694		0.000	6/30/2008
	GPS HASSARI	BALAKOT	5.694		0.000	6/30/2008
	GGPS KASHTRA	BALAKOT	5.694		0.000	6/30/2008
	GGPS SUGH DAR	BALAKOT	5.694		0.000	6/30/2008
	GGPS SARWI	BALAKOT	5.694		0.000	6/30/2008
	GPS BATORA	BALAKOT	5.694		0.000	6/30/2008
	GPS SIAL	BALAKOT	5.694		0.000	6/30/2008
	GPS BURAJ	BALAKOT	5.694		0.000	6/30/2008
64	GPS HANDA DANA	BALAKOT	5.694		0.000	6/30/2008
64	GGPS BANI KARNOL	BALAKOT	5.694	5.694	0.000	6/30/2008
65	GGPS DHERI SHOWAI (DOGA)	BALAKOT	5.694	5.694	0.000	6/30/2008
05		IDALANUI	J 5.694	L 5.694	L 0.000	0/30/200

PACKAGE	SCH	TEHSIL	LOCAL	LOCAL	FOREN	COMP DATE
			COST	ALLOC	ALLOC	
65	GGPS KARNOL	BALAKOT	5.694		0.000	6/30/2008
	GGPS BOGAH	BALAKOT	5.694		0.000	6/30/2008
	GPS BAGAH	BALAKOT	5.694		0.000	6/30/2008
	GPS LOWER BHURAJ	BALAKOT	5.694	5.694	0.000	6/30/2008
	GPS PORE	BALAKOT	5.694	5.694	0.000	6/30/2008
	GPS BARAR KOT	BALAKOT	5.694	5.694	0.000	6/30/2008
66	GPS DANNA MUHAMMAD JAN	BALAKOT	5.694	5.694	0.000	6/30/2008
67	GPS DADAR QADEEM	MANSEHRA	5.694	5.694	0.000	6/30/2008
	GGPS BAKKI	MANSEHRA	5.694	5.694	0.000	6/30/2008
67	GGPS GRAN THALI	MANSEHRA	5.694		0.000	6/30/2008
67	GGPS CHONTARY	MANSEHRA	6.974		0.000	6/30/2008
68	GGPS ELAHI MANG	MANSEHRA	5.694		0.000	6/30/2008
	GGPS JABBAR SUM	MANSEHRA	5.694	5.694	0.000	6/30/2008
	GGPS TUMBAH	MANSEHRA	5.694	5.694	0.000	6/30/2008
68	GPS JANO MANDI	MANSEHRA	5.694	5.694	0.000	6/30/2008
68	GPS KOT DALBANI	MANSEHRA	5.694	5.694	0.000	6/30/2008
69	GPS BANDA GESUCH	MANSEHRA	8.803	8.803	0.000	6/30/2008
69	GPS JABORI	MANSEHRA	6.602	6.602	0.000	6/30/2008
70	GPS METHAL	MANSEHRA	8.803	8.803	0.000	6/30/2008
70	GPS DAGRA	MANSEHRA	5.694	5.694	0.000	6/30/2008
71	GPS BUN DHODAR	MANSEHRA	5.694	5.694	0.000	6/30/2008
71	GGPS KAYAN METHAL	MANSEHRA	6.974	6.974	0.000	6/30/2008
71	GPS NIKKI MOHRI	MANSEHRA	5.694	5.694	0.000	6/30/2008
72	GPS BAGAN BAILA	MANSEHRA	5.694	5.694	0.000	6/30/2008
72	GPS SACHAN KALAN	MANSEHRA	5.694	5.694	0.000	6/30/2008
72	GGPS SACHAN KHURD	MANSEHRA	6.974	6.974	0.000	6/30/2008
73	GPS KARI NAWAZ ABAD	MANSEHRA	5.694	5.694	0.000	6/30/2008
73	GPS SAID ABAD	MANSEHRA	8.803	8.803	0.000	6/30/2008
73	GPS SERI KAMASHI	MANSEHRA	6.602	6.602	0.000	6/30/2008
74	GHSS SHERPUR	MANSEHRA	30.210	30.210	0.000	6/30/2008
75	GGPS SIKANDARA	MANSEHRA	5.694	5.694	0.000	6/30/2008
75	GPS SIKANDARA	MANSEHRA	5.694	5.694	0.000	6/30/2008
75	GPS JABA MALIK PUR	MANSEHRA	6.602	6.602	0.000	6/30/2008
76	GPS BANDA PIRAN	MANSEHRA	6.602	6.602	0.000	6/30/2008
	GPS INAYAT ABAD	MANSEHRA	5.694	5.694	0.000	6/30/2008
77	GPS CHOTA BALA	MANSEHRA	6.602		0.000	
	GPS CHOTA PAYEEN	MANSEHRA	5.694		0.000	
	GPS BHANDAR	MANSEHRA	5.694		0.000	6/30/2008
78	GPS SARI PANJOOL (SERI)	MANSEHRA	5.694		0.000	6/30/2008
	GPS NALLA JABBAR	MANSEHRA	6.602	6.602	0.000	6/30/2008
78	GPS JACHA NO.2	MANSEHRA	5.694		0.000	6/30/2008
	GPS JACHA NO.1	MANSEHRA	5.694		0.000	
	GPS MOHRI	MANSEHRA	5.694		0.000	6/30/2008
79	GPS SARYALA	MANSEHRA	5.694		0.000	6/30/2008
	GPS THAR (Mandagucha)	MANSEHRA	5.694		0.000	6/30/2008
	GPS BAIDRA	MANSEHRA	5.694		0.000	<b>.</b>
80	GPS CHANJA	MANSEHRA	5.694		0.000	6/30/2008
	GPS CHAPRRA CHOSHAL	BALAKOT	5.694	5.694	0.000	6/30/2008
81	GPS CHOSHAL	BALAKOT	5.694	5.694	0.000	6/30/2008
81	GPS GHANAILA	BALAKOT	5.694	5.694	0.000	6/30/2008
81	GPS BAN	BALAKOT	5.694		0.000	6/30/2008
82	GGPS DANA GHANALA	BALAKOT	6.974	6.974	0.000	6/30/2008

PACKAGE	SCH	TEHSIL	LOCAL	LOCAL	FOREN	COMP DATE
			COST	ALLOC	ALLOC	
82	GPS BAGHAR	BALAKOT	5.694	5.694	0.000	6/30/2008
$\overline{}$	GPS PANDHER	BALAKOT	5.694		0.000	6/30/2008
	GPS PATTAN MESACH	BALAKOT	5.694		0.000	6/30/2008
	GGPS SUWAN	BALAKOT	6.974		0.000	6/30/2008
	GGPS SUCHAN NADI	BALAKOT	6.974		0.000	6/30/2008
$\overline{}$	GPS KHAIT	BALAKOT	6.602		0.000	6/30/2008
	GPS DANDAR	BALAKOT	5.694		0.000	6/30/2008
	GPS BARNA	BALAKOT	5.694		0.000	6/30/2008
	GHS KHAIT SERASH	BALAKOT	16.436		0.000	6/30/2008
	GPS KOT GALI	BALAKOT	5.694		0.000	6/30/2008
	GPS PATLANG	BALAKOT	5.694		0.000	6/30/2008
	GPS REEN	BALAKOT	5.694		0.000	6/30/2008
$\overline{}$	GPS BUDWAR	BALAKOT	5.694		0.000	6/30/2008
$\overline{}$	GPS BAIDA GHANOOL	BALAKOT	5.694		0.000	6/30/2008
	GPS DABRIAN	BALAKOT	5.694		0.000	6/30/2008
	GPS MUNNA	BALAKOT	5.694		0.000	6/30/2008
	GGPS SANDU SANGAR	BALAKOT	5.694		0.000	6/30/2008
	GPS HASSAM ABAD	BALAKOT	5.694		0.000	6/30/2008
	GGPS KARA	BALAKOT	5.694		0.000	6/30/2008
	GGPS PAPRANG	BALAKOT	5.694		0.000	6/30/2008
	GPS THAWAN	BALAKOT	5.694		0.000	6/30/2008
	GGPS DABRIAN	BALAKOT	5.694		0.000	6/30/2008
	GPS GALI GHANOOL	BALAKOT	5.694		0.000	6/30/2008
	GPS GOHAR BANDI	BALAKOT	5.694		0.000	6/30/2008
	GPS HUNDI ARBAN	BALAKOT	5.694		0.000	6/30/2008
	GGPS BAIDA GHANOOL	BALAKOT	6.974		0.000	6/30/2008
	GPS RATTA NALLA	BALAKOT	5.694		0.000	6/30/2008
	GPS NOORI	BALAKOT	5.694		0.000	6/30/2008
	GGPS SANJAR (KAWAI)	BALAKOT	5.694		0.000	6/30/2008
	GGPS SHANGRIAN	BALAKOT	5.694		0.000	6/30/2008
	GPS LASSA DARBAND	BALAKOT	5.694		0.000	6/30/2008
	GPS BUDI DANAKKAH	BALAKOT	5.694		0.000	6/30/2008
	GPS NOORI BALA	BALAKOT	5.694	5.694	0.000	6/30/2008
91	GPS LOGI PARAS	BALAKOT	5.694	5.694	0.000	6/30/2008
92	GGHS JAREED	BALAKOT	16.436	16.436	0.000	6/30/2008
	GHS BAILA MANOOR	BALAKOT	16.436	•	<del></del>	
94	GGPS PHAGAL	BALAKOT	7.882	7.882	0.000	6/30/2008
94	GPS ANDRASI PHAGAL	BALAKOT	8.803	8.803	0.000	6/30/2008
95	GPS AGLA GRAN	BALAKOT	5.694	5.694	0.000	6/30/2008
95	GGPS DARSERI(NARAN)	BALAKOT	5.694	5.694	0.000	6/30/2008
95	GPS LARI KAGHAN	BALAKOT	5.694	5.694	0.000	6/30/2008
95	GPS PALUDRAN	BALAKOT	5.694	5.694	0.000	6/30/2008
96	GPS BAGNO	BALAKOT	5.694	5.694	0.000	6/30/2008
96	GPS BARI MAIDAN	BALAKOT	5.694	5.694	0.000	6/30/2008
96	GPS DHAM DHAMA	BALAKOT	5.694	5.694	0.000	6/30/2008
96	GPS DHANI KAMAL BAN	BALAKOT	5.694	5.694	0.000	6/30/2008
97	GPS BUTTIAN MANOOR	BALAKOT	5.694	5.694	0.000	6/30/2008
97	GPS BANDA MANOOR	BALAKOT	5.694	5.694	0.000	
97	GPS BISHLA MANOOR	BALAKOT	6.602	6.602	0.000	6/30/2008
97	GPS DOHAR MANOOR	BALAKOT	5.694	5.694	0.000	6/30/2008
	GPS BELA JAREED	BALAKOT	5.694	5.694	0.000	6/30/2008
98	GPS SHALAI DADAR	BALAKOT	5.694	5.694	0.000	6/30/2008

PACKAGE	SCH	TEHSIL	LOCAL	LOCAL	FOREN	COMP DATE
			COST	ALLOC	ALLOC	
98	GGPS BUTTAN JAREED	BALAKOT	5.694	5.694	0.000	6/30/2008
98	GPS BOGRA	BALAKOT	5.694	5.694	0.000	6/30/2008
98	GGPS KATHA BARI JAREED	BALAKOT	5.694	5.694	0.000	6/30/2008
99	GPS BUTTAN BALA	BALAKOT	5.694	5.694	0.000	6/30/2008
99	GPS BUTTAN	BALAKOT	5.694	5.694	0.000	6/30/2008
99	GGPS DHANO DHERI	BALAKOT	5.694	5.694	0.000	6/30/2008
99	GPS DHANI DHANOO	BALAKOT	6.602	6.602	0.000	6/30/2008
100	GPS BALYANI	OGHI	5.694	5.694	0.000	6/30/2008
	GPS SADU KHAN	OGHI	5.694		0.000	6/30/2008
100	GPS UTLAIR	OGHI	5.694		0.000	6/30/2008
100	GGPS KAROR MADA KHEL	OGHI	5.694	5.694	0.000	6/30/2008
	GGPS JUDBAH	OGHI	5.694	5.694	0.000	6/30/2008
101	GGPS BIMBIL (K.D.)	OGHI	5.694	5.694	0.000	6/30/2008
101	GGPS CHIRA KOTE	OGHI	5.694		0.000	6/30/2008
101	GGPS BADER	OGHI	5.694		0.000	6/30/2008
	GPS KAROOR	OGHI	5.694		0.000	6/30/2008
101	GPS SONIA MADA KHEL	OGHI	5.694		0.000	6/30/2008
101	GPS DOUR MERA	OGHI	5.694		0.000	6/30/2008
	GPS BANJOO BANDA	OGHI	5.694		0.000	6/30/2008
	GPS BERAN	OGHI	5.694		0.000	6/30/2008
	GPS DHERI KAK KHAIL	OGHI	5.694		0.000	6/30/2008
102	GPS KONDARY	OGHI	5.694		0.000	6/30/2008
102	GPS SHAH DUG	OGHI	5.694	5.694	0.000	6/30/2008
	GPS ZILAR GAY	OGHI	5.694		0.000	6/30/2008
	GPS LUNDI TURLY	OGHI	5.694		0.000	6/30/2008
	GPS BANDA FEROZE KHAN	OGHI	5.694	5.694	0.000	6/30/2008
	GPS HAWA GALI	OGHI	5.694		0.000	6/30/2008
	GGPS SHAHDORE	OGHI	5.694		0.000	6/30/2008
	GPS SHAHDOORE PAIN	OGHI	6.602	6.602	0.000	6/30/2008
	GPS BATANG MERA	MANSEHRA	5.694		0.000	6/30/2008
	GPS REERH	MANSEHRA	8.803		0.000	6/30/2008
	GPS UJARIAN	MANSEHRA	5.694		0.000	6/30/2008
	GGHS CHITTA BATTA	MANSEHRA	16.436		0.000	6/30/2008
	GPS PHULALA	MANSEHRA	5.694		0.000	6/30/2008
	GGPS GALI MUGHLAN	MANSEHRA	5.694	5.694	0.000	6/30/2008
	GGPS KALAS PAIRAN	MANSEHRA	5.694		0.000	6/30/2008
	GPS BEHALI	MANSEHRA	6.602	-		-
	GPS REHAR	MANSEHRA	5.694		0.000	6/30/2008
	GPS HUSSAINIAN	MANSEHRA	6.602			6/30/2008
	GPS MATEHAL	MANSEHRA	5.694			6/30/2008
	GGPS POTTA	MANSEHRA	5.694			6/30/2008
	GPS OGRA	MANSEHRA	5.694			
	GPS KHUSHALA	MANSEHRA	5.694		0.000	6/30/2008
	GPS GHAZI KOT	MANSEHRA	6.602	6.602	0.000	6/30/2008
	GPS CHIKIA	MANSEHRA	6.602	6.602	0.000	6/30/2008
	GPS KHARAR MAIRA	MANSEHRA	6.602	6.602	0.000	6/30/2008
	GGPS GANDA	MANSEHRA	5.694		0.000	6/30/2008
	GPS BANDA SYDAN KATHAI	OGHI	6.602		0.000	6/30/2008
	GPS KHABAL BALA	OGHI	5.694		0.000	6/30/2008
	GPS LAMA CHIKKAR	OGHI	5.694		0.000	6/30/2008
	GPS KHABAL PAYEEN	OGHI	6.602	6.602	0.000	6/30/2008
112	GPS CHAJJAR BALA	OGHI	5.694	5.694	0.000	6/30/2008

PACKAGE	SCH	TEHSIL	LOCAL	LOCAL	FOREN	COMP DATE
			COST	ALLOC	ALLOC	
112	GPS CHARRAN GADA	OGHI	5.694	5.694	0.000	6/30/2008
	GGPS CHARRAN GADA	OGHI	5.694	5.694	0.000	6/30/2008
	GPS SAFFEDA BALA	OGHI	5.694	5.694	0.000	6/30/2008
	GPS HUSSAN BANDA	OGHI	6.602	6.602	0.000	6/30/2008
	GPS TEER BAT	OGHI	5.694	5.694	0.000	6/30/2008
	GPS KHAND GRAN	OGHI	5.694	5.694	0.000	6/30/2008
	GPS DARRA	OGHI	5.694	5.694	0.000	6/30/2008
	GGPS TRAWARA	OGHI	5.694	5.694	0.000	6/30/2008
	GPS DEED WAR	OGHI	5.694	5.694	0.000	6/30/2008
	GPS BAND UMAR SHAH	OGHI	5.694	5.694	0.000	6/30/2008
	GPS HARI MAIRA	OGHI	5.694	5.694	0.000	6/30/2008
	GGHS SHERGARH	OGHI	16.436	16.436	0.000	6/30/2008
	GPS JOR BAFFA	OGHI	5.694	5.694	0.000	6/30/2008
	GPS PHAGORA	OGHI	5.694	5.694	0.000	6/30/2008
	GPS BATKARAR CHATTA	OGHI	5.694	5.694	0.000	6/30/2008
	GPS BANDI SHUNGLI	OGHI	6.602	6.602	0.000	6/30/2008
116	GPS JIGGI PAIN	OGHI	5.694	5.694	0.000	6/30/2008
117	GPS KARORI	OGHI	6.602	6.602	0.000	6/30/2008
117	GGPS KARORI BALA	OGHI	5.694	5.694	0.000	6/30/2008
117	GGPS LASSA NAMBAL	OGHI	5.694	5.694	0.000	6/30/2008
117	GGPS NUMBAL	OGHI	5.694	5.694	0.000	6/30/2008
117	GPS NAMBAL	OGHI	5.694	5.694	0.000	6/30/2008
118	GHS THAKRA	OGHI	16.436	16.436	0.000	6/30/2008
119	GPS BATERWAI	OGHI	5.694	5.694	0.000	6/30/2008
119	GPS MIANA DOGA	OGHI	5.694	5.694	0.000	6/30/2008
119	GPS MALHAR	OGHI	8.803	8.803	0.000	6/30/2008
119	GPS SARI MALWAL	OGHI	5.694	5.694	0.000	6/30/2008
120	GHS SALA BAT	OGHI	16.436	16.436	0.000	6/30/2008
121	GPS BRADAR	OGHI	8.803	8.803	0.000	6/30/2008
121	GPS PHULDAR	OGHI	5.914	5.914	0.000	6/30/2008
121	GPS DOKAL GHAZIKOT	OGHI	6.602	6.602	0.000	6/30/2008
	Construction of various buildings	Environment				
			440.000	00.444		0/00/0000
	in Kaghan Forest Division	Balakot	119.099	80.441	0.000	6/30/2009
	Construction of various buildings					
	in Siran Forest Division	Mansehra	97.389	70.954	0.000	6/30/2009
	Construction of various buildings					
	in Agror Tanawal Forest Division	Oghi	24.729	12.729	0.000	6/30/2009
	Construction of various buildings					
	in Kunhar Watershed Forest					
	Division		28.011	20.011		6/30/2009
	ADF Office, Bunglow and Quarter					
1		Balakot	8.488	5.488	0.000	6/30/2009
1	Shinu Trout Hatchery Kaghan	Balakot	10.438	6.438	0.000	6/30/2009
	ADF Camp Office Naran	Balakot	5.478	4.398		6/30/2009
1	Icherian Carp Hatchery	Mansehra	2.826	2.826	0.000	6/30/2008

PACKAGE	SCH	TEHSIL	LOCAL	LOCAL	FOREN	COMP DATE
			COST	ALLOC	ALLOC	
	Reconstruction of Information					
	center at Dhodial Pheasantry	Mansehra	2.400	2.400	0.000	6/30/2008
	Reconstruction of Breeding Center					
	at Dhodial Pheasantry	Mansehra	2.400	2.400	0.000	6/30/2008
	Reconstruction of Kund Watcher					
	Hut at Shinkiari Top	Mansehra	1.280	1.280	0.000	6/30/2008
	Reconstruction of Kanshian					
	Watcher Hut at Balakot	Balakot	1.280	1.280	0.000	6/30/2008
	Reconstruction of Dispensary at					
	Saif-ul-Malook	Balakot	0.230	0.230	0.000	6/30/2008
	Reconstruction of Toilets at Saif-ul	-				
	Malook National Park	Balakot	0.200	0.200	0.000	6/30/2008
		Governance				
	DDOR Residence / A.D.W&S					
l 1	Deptt Residence, Oghi	Oghi	5.760	5.760	0.000	6/30/2008
	Sub Engineer Quarter (Old)	Oghi	4.320			
	Inspection Bungalow Sharkool	Mansehra	7.680	7.680	0.000	
_						5, 5 5, 2 5 5
2	Inspection Bungalow Sathan Gali	Mansehra	7.680	7.680	0.000	6/30/2008
	Inspeciton Bungalow Oghi	Oghi	5.760			
	District Nazim residence	Mansehra	6.720	6.720	0.000	
2	District Planning Officer Posidence	Mancohra	5.760	5.760	0.000	6/30/2008
	District Planning Officer Residence Old Tehsil Building Mansehra	Mansehra	19.200	19.200	0.000	6/30/2008
	Putwar Khana Mansehra	Mansehra	1.991	1.991	0.000	6/30/2008
	DCO Residence	Mansehra	9.600	9.600		6/30/2008
3	Patwar Khana 3-No: (Jared ,	Mansema	9.000	9.000	0.000	0/30/2006
1	Kawai & Doga.)	Balakot	11.946	11.946	0.000	6/30/2008
	Union Nazim Office 6 No Ghari Habibullah ,Shohal Mazullah, Satbani, Ghanool ,Kaghan &					
4	Kawai	Balakot	11.520	11.520	0.000	6/30/2008
	Unioun counsel Office 4 No					
4	Oghi,Belian,Dilbori,Bandi Sungli	Oghi	7.964	7.964	0.000	6/30/2008
4	Union Nazim Offices 8 No. Bogarmang, Hilkot, Battal, Jabbar Devli, Sachan Kalaan, Chattar Plain, Jabbori and Ichrian	Mansehra	15.360	15.360	0.000	6/30/2008
	Construction of Residences for		04.400	04.400		0/00/0000
6	Judges (6 No)	Balakot	21.120	21.120	0.000	6/30/2008
	Repair of Unioun Counsel Office 12 Nos: Mansehra City (2#), Bherkund,Shoukatabad, Perhinna, Tanda, Dhodial, Shinkiari, Sum Elahi Mang, Sawan Maira and					
7	Sandasar, Mansehra Rural.	Mansehra	5.040	5.040	0.000	6/30/2008
0	District Jail Mansehra & Zilla	Managhra	7 200	7 200	0.000	6/20/2009
<u>8</u>	Council Hall	Mansehra	7.200	7.200	0.000	6/30/2008

PACKAGE	SCH	TEHSIL	LOCAL	LOCAL	FOREN	COMP DATE
			COST	ALLOC	ALLOC	
8	8 No Bungalows grade 17 to 19	Mansehra	1.200	1.200	0.000	6/30/2008
8	6 No Bungalows grade 15 to 17	Mansehra	1.440	1.440	0.000	6/30/2008
8	5 No qtr Ghazi Town Ship	Mansehra	0.720	0.720	0.000	6/30/2008
8	DCO Office	Mansehra	0.600	0.600	0.000	6/30/2008
8	Circuit House Mansehra	Mansehra	0.600	0.600	0.000	6/30/2008
8	Old Circuit House Mansehra	Mansehra	1.200	1.200	0.000	6/30/2008
8	DOR Office	Mansehra	0.600	0.600	0.000	6/30/2008
	DOR Bungalow	Mansehra	0.960			6/30/2008
	New Tehsil Building Mansehra	Mansehra	2.400	2.400	0.000	6/30/2008
	Office of Tehsil Nazim, Naib Nazim	Oghi	4.800	4.800	0.000	6/30/2008
1	Reconstruction of Police Station Garhi Habibullah	Balakot	21.604	21.604	0.000	6/30/2008
	Reconstruction & Rehabilitation of Police Station Kaghan	Balakot	21.539	21.539	0.000	6/30/2008
	Reconstruction & Rehabilitation of Police Post Naran	Balakot	2.596	2.596	0.000	6/30/2008
	Recnstruction & Rehabilitation of Police Station Shinkiari	Mansehra	21.528	21.528	0.000	6/30/2008
	Recnstruction & Rehabilitation of Police Station Baffa	Mansehra	21.528	21.528	0.000	6/30/2008
	Reconstruction/Rehabilitation of Police Station Battal	Mansehra	22.093	22.093	0.000	6/30/2008
	Repair of DPO House Mansehra	Mansehra	5.760	5.760	0.000	6/30/2008
	Repair of DPO Office Mansehra	Mansehra	0.500	0.500	0.000	6/30/2008
	Repair of Police Post Karmang	Mansehra	0.200	0.200	0.000	6/30/2008
	Repair of Police Post Kotley Bala Repair of Police Post Baffa	Mansehra	0.200	0.200	0.000	6/30/2008
	Doraha	Mansehra	0.200	0.200	0.000	6/30/2008
	Repair of Police Post Susal Gali	Mansehra	0.200	0.200	0.000	6/30/2008
	Repair of Police Post Sharkool	Mansehra	0.200	0.200	0.000	6/30/2008
	Reconstruction/Rehabilitation of Police Post Bandi Praw	Oghi	2.596	2.596	0.000	6/30/2008
	Reconstruction of SHO Residence Oghi	Oghi	2.449	2.449	0.000	6/30/2008
	Repair of Police Lines Mansehra ASI Residence	Mansehra Balakot	5.000 1.600			6/30/2008 6/30/2008
	Luci i residelice	Dalakot	1.000	1.000	0.000	0/30/2000

PACKAGE	SCH	TEHSIL	LOCAL	LOCAL	FOREN	COMP DATE
			COST		ALLOC	
	DSP Investigation office	Mansehra	0.225			
	DSP Office Balakot	Balakot	0.640	1		
	DSP Residence	Balakot	0.920	0.920	0.000	6/30/2008
	Garrage of Police Station Balakot	Balakot	0.560	0.560	0.000	6/30/2008
	Kitchen & Mess of Police Station Balakot	Balakot	1.920	1.920	0.000	6/30/2008
	Reconstruction of Mosque at Police Station Balakot	Balakot	0.800	0.800	0.000	6/30/2008
	Muharrar Residence	Balakot	0.970	0.970	0.000	6/30/2008
	Repair of Police Post Oghi	Oghi	0.720	0.720	0.000	6/30/2008
	Police Post Lassan Nawab	Mansehra	0.500	0.500	0.000	6/30/2008
	Police Post Lassan Thakral	Mansehra	0.500	0.500	0.000	6/30/2008
	Police Station Balakot	Balakot	15.200			
	Muharrar Residence 2 No	Mansehra	1.920			
	Police Post Batrasi	Balakot	0.500			
	Police Fost Battasi Police station Darband	Oghi	1.500	1		
	Police Station Oghi	Oghi	3.393			
	Police Station Ogni	Mansehra	14.080			
	Police Station Finding	Mansehra	16.727		0.000	
<u> </u>	Repair of Police Post Jabba					
	·	Mansehra	0.500			
	SHO Residence, Balakot	Balakot	1.280	1.280	0.000	6/30/2008
	SHO Residence, Mansehra	Mansehra	0.470	0.470	0.000	6/30/2009
	Reconstruction of 06 No Food Godowns of Food Department in					
	Tehsil Mansehra	Mansehra	70.000	70.000	0.000	6/30/2008
	Reconstruction of offices of					
	EDO/DO/AO cum Delivery					0/00/0000
	Centres	Mansehra	8.000			
	Repair of Police Post Darband	Oghi	0.500	0.500	0.000	6/30/2008
	Construction of Bar Room in Tehsil Balakot	Balakot	1.600	1.600	0.000	6/30/2008
	Construction of 03 type IV Residence for W&S Department					
	Staff in Tehsil Balakot Construction of Garrage in Tehsil	Balakot	2.909	2.909	0.000	6/30/2008
	Balakot	Balakot	0.560	0.560	0.000	6/30/2008
	Construction of Store in Tehsil Balakot	Balakot	0.960	0.960	0.000	6/30/2008
	Construction of residences for Class-IV type V for W&S Department Staff in Tehsil Balakot (02 nos.)		1.664	1.664	0.000	6/30/2008
	Reonstruction of Sub Engineer Quarters along with Boundary wall					
	in Tehsil Mansehra (03 Nos.)	Mansehra	3.200	3.200	0.000	6/30/2008
	Reconstruction of Sub Engineer Qauter Battal in Tehsil Mansehra	Mansehra	1.600	1.600	0.000	6/30/2008

PACKAGE	SCH	TEHSIL	LOCAL	LOCAL	FOREN	COMP DATE
			COST	ALLOC	ALLOC	
	Construction of 04 No Putwar Khana in Tehsil Balakot (UCs Balakot, Garhi Habibullah, Kaghan					
	& Mohandri)  Construction of Assistant	Balakot	6.637	6.637	0.000	6/30/2008
	Commissioner Residence in					
	Tehsil Balakot	Balakot	6.400	6.400	0.000	6/30/2008
	Construction of Assistant Director W&S Department Residence in		0.000	0.000	0.000	0/00/0000
	Tehsil Balakot  Construction of Sub Engineer	Balakot	3.988	3.988	0.000	6/30/2008
	W&S Department Residence in					
	Tehsil Balakot	Balakot	1.600	1.600	0.000	6/30/2008
	Construction of Tehsil Building	Balakot	1.000	1.000	0.000	0/00/2000
	Balakot in Tehsil Balakot	Balakot	3.040	3.040	0.000	6/30/2008
	Construction of Tehsildar		İ			
	Residence in Tehsil Balakot	Balakot	3.520			
	Police Post Dilbori	Oghi	0.720	0.720	0.000	6/30/2008
	Reconstruction of Old Store in		3.504	3.504	0.000	6/30/2008
	Tehsil Oghi Reconstruction of Sub Engineer	Oghi	3.304	3.304	0.000	0/30/2000
	W&S Department in Tehsil Oghi	Oghi	3.600	3.600	0.000	6/30/2008
	Reconstruction of 01 No Civil		0.000	0.000	0.000	0,00,200
	judge Residence in Tehsil Balakot	Balakot	3.520	3.520	0.000	6/30/2008
	Reconstruction of 03 No Residence Type IV for Residence of W&S Department Staff in Tehsil Oghi		4.704	4.704	0.000	6/30/2008
	Reconstruction of Inspection				0.000	0/00/2000
	Bunglow Kaghan in Tehsil Balakot		6.400	6.400	0.000	6/30/2008
	Reconstruction of 02 No Court Rooms in Tehsil Balakot	Balakot	4.832	4.832	0.000	6/30/2008
	Reconstruction of Putwar Khana in Tehsil Mansehra (Parhena)	Mansehra	1.659	1.659	0.000	6/30/2008
	Reconstruction of Putwar Khana in Tehsil Mansehra (Phulra)	Mansehra	1.659	1.659	0.000	6/30/2008
	Reconstruction of Putwar Khana		1.650			
	in Tehsil Mansehra ( Baffa) Reconstruction of Putwar Khana	Mansehra	1.659	1.659	0.000	0/30/2000
	in Tehsil Mansehra (Bagrian)	Mansehra	1.659	1.659	0.000	6/30/2008
	Reconstruction of Putwar Khana in Tehsil Mansehra (Choian)	Mansehra	1.659	1.659	0.000	6/30/2008
	Reconstruction of Putwar Khana in Tehsil Mansehra (Bherkund)	Mansehra	1.659	1.659	0.000	6/30/2008
	Reconstruction of Putwar Khana in Tehsil Mansehra (Dharvial)		1.659			
	Reconstruction of Putwar Khana in Tehsil Mansehra (Khaki)		1.659			

PACKAGE	SCH	TEHSIL	LOCAL	LOCAL	FOREN	COMP DATE
			COST	ALLOC	ALLOC	
	Reconstruction of Assitant Director					
	W&S Department Office in Tehsil					
	Oghi	Oghi	6.400	6.400	0.000	6/30/2008
	Reconstruction of Inpection					
	Bunglow Ahl in Tehsil Mansehra	Mansehra	6.400	6.400	0.000	6/30/2008
	Reconstruction of Inspection					
		<b>.</b>	0 400	0.400	0.000	0/00/0000
	Bunglow Balakot in Tehsil Balakot		6.400	6.400	0.000	6/30/2008
	Reconstruction of Inspection Bunglow Kawai in Tehsil Balakot	Balakot	6.400	6.400	0.000	6/30/2008
	Reconstruction of Inspection		0.400	0.400	0.000	0/30/2000
	Bunglow Mohandri in Tehsil	I				
	Balakot	Balakot	7.680	7.680	0.000	6/30/2008
	Reconstruction of Rest House		7.000	7.000	0.000	0/00/2000
	Garhi Habibullah in Tehsil					
	Balakot	Balakot	6.400	6.400	0.000	6/30/2008
	Repair of 02 No Category III		000	01.100	0.000	0,00,200
	Quarters in old W&S Colony					
	Mansehra	Mansehra	6.508	6.508	0.000	6/30/2008
	Repair of Servant Quarter Circuit					
	House Mansehra	Mansehra	0.200	0.200	0.000	6/30/2008
	Repair of 01 No Category III					
	Quarter in New W&S Colony					
	Mansehra	Mansehra	1.200	1.200	0.000	6/30/2008
	Repair of 03 No Quarters of DCO					
	Servant Mansehra	Mansehra	0.300	0.300	0.000	6/30/2008
	Repair of Assistant Director W&S					
	Deptt Residence Mansehra	Mansehra	2.000	2.000	0.000	6/30/2008
	Repair of Deputy Director W&S					
	Deptt Residence Mansehra	Mansehra	0.200	0.200	0.000	6/30/2008
	Repair of District Account Office	I				
	Mansehra	Mansehra	1.000			
	Repair of Press Club Mansehra	Mansehra	0.400	0.400	0.000	6/30/2008
	Repair of Tehsildar Residence		4 000	4 000	0.000	0/00/0000
	Oghi	Mansehra	1.200	1.200	0.000	6/30/2008
	Repair of Tehsildar/Naib Tehsildar	Mansehra	0 000	0.800	0.000	6/30/2008
	Residence Mansehra	Iwansenra	0.800	0.800	0.000	6/30/2008
		Livelihood				
	Reconstruction of Agriculture					
	office/Service Delivery Center	I				
	Baffa, Mansehra.	Mansehra	2.272	2.272	0.000	6/30/2008
	Reconstruction of Civil Veterinary					
	Hospital, Battal, Mansehra	Mansehra	11.998	11.998	0.000	6/30/2008
	Reconstruction of Civil Veterinary					
	Hospital, Garri Habibullah,					
	Mansehra	Mansehra	11.998	11.998	0.000	6/30/2008
	Reconstructuion of Civil Veterinary					
	Hospital Kaghan	Balakot	7.788	7.788	0.000	6/30/2008

PACKAGE	SCH	TEHSIL	LOCAL	LOCAL	FOREN	COMP DATE
			COST	ALLOC	ALLOC	
	Reconstructuion of Civil Veterinary					
	Hospital Sawan Meira	Mansehra	7.788	7.788	0.000	6/30/2008
	Reconstructuion of Civil Veterinary					
	Hospital Moorat Mara	Mansehra	7.788	7.788	0.000	6/30/2008
	Formation and Implementation of					
	CLRPs		58.477	58.477	0.000	6/30/2008
		PHE				
	WSS Malloga, Oghi	Oghi	3.807	3.007	0.000	6/30/2009
	WSS Dharra Haji Qammar, Oghi	Oghi	1.358	1		
	WSS Oghi, Head quarter	Oghi	6.449			
	WSS Rashida Manchoora, Oghi	Oghi	4.934			
	WSS Chajjar Bala, Oghi	Oghi	1.557	1.557	0.000	L
	WSS Bartooni Basi Khel, Kala	- 5				
	Dhaka	Oghi	2.881	1.881	0.000	6/30/2009
	WSS Maira Akazai, Kala Dhaka	Oghi	3.515			6/30/2009
	WSS Bio Hassan Zai, Kala Dhaka	Oghi	0.919	0.419	0.000	6/30/2009
	WSS Maira Mada Khel, Kala	Ogrii	0.919	0.413	0.000	0/30/2003
	Dhaka	Oghi	3.937	2.937	0.000	6/30/2009
	WSS Roh Baghal Char, Balakot	Balakot	3.306			6/30/2009
	WSS Dhangri	Mansehra	6.570			
	WSS Banda piran	Mansehra	8.760	1		
	WSS Jabori	Mansehra	4.167	1.667	0.000	
	WSS Garhi Habibulllah	Balakot	12.060			
	WSS Ghanool	Balakot	4.241			L
	WSS Butti Bajna	Oghi	1.182			
	WSS Shamdhara	Oghi	1.875			
	WSS Kathai	Oghi	1.482			
	WSS Chamial	Oghi	1.663	<del></del>		
	WSS Manjoria Akazai	Oghi	1.678			
	WSS Khanian Potendes	Balakot	3.837	3.837	0.000	
	WSS Jiggan	Balakot	4.304			L
	WSS Shingri Bela	Balakot	2.117	2.117	0.000	6/30/2008
	WSS Joe Sacha	Balakot	1.430			
	WSS Bhotto Bandi	Oghi	1.699			
	WSS Shergarh	Oghi	2.673			
	WSS Seri Mehar Gul	Oghi	9.450			
	WSS Hawa Gali	Oghi	1.918			L
	WSS Sokal	Oghi	0.602			ļ
	WSS Chota Treda	Mansehra	2.300			
	WSS Banda Gie Sach	Mansehra	2.000			
	WSS Dagra	Mansehra	2.000			
	WSS Kalawan Sundi Mar	Mansehra	7.500			
	WSS Khan Shakoora	Mansehra	3.000			
	WSS Sachan Kalan	Mansehra	4.800			L
	Hassa Sobrian	Balakot	1.980			
	WSS Shinkiari	Mansehra	2.903			
	WSS Pakhwal	Mansehra	4.954			
	WSS Bensian	Mansehra	0.700			
	WSS Dakka	Mansehra	0.700			

PACKAGE	SCH	TEHSIL	LOCAL	LOCAL	FOREN	COMP DATE
			COST	ALLOC	ALLOC	
	WSS Lunda Jalmada	Mansehra	0.800	0.800		
	WSS Bradar Kajla	Oghi	0.447	0.447	0.000	
	WSS Sunj Danna	Oghi	2.000			
	WSS Daur Payeen	Oghi	0.614		0.000	
	WSS Kongaar Hassanzai	Oghi	0.277	0.277	0.000	
	WSS Kunhar Sharif	Oghi	0.735			
	WSS New Killi Hassanzai	Oghi	1.740			
	WSS Shattal	Oghi	0.409			
	WSS Sural	Oghi	0.519	0.519		
	WSS Tiagram	Oghi	0.422	0.422	0.000	
	WSS Zizari	Oghi	1.208	1.208	0.000	6/30/2008
	Rehabilitation/Reconstruction of					
	office/ residential buildings	Mansehra	1.164	1.164	0.000	6/30/2008
	left over schemes (47 nos) of W &					
	S Dept.		136.300	136.300	0.000	6/30/2008
		Roads				
	Rehabilitation & B/T of Gulderi					
1	Bissain Road - 7 KM (ADB)	Balakot	18.220	18.220	0.000	6/30/2008
	Rehabilitation & B/T Garhi					
	Habibullah Shaheed Gali Road - 6					
1	KM (ADB)	Balakot	24.482	24.482	0.000	6/30/2008
	Rehabilitation of Attar Shisha					
	Garhi Habibullah Road - 15 KM					
2	(ADB)	Mansehra	66.880	66.880	0.000	6/30/2008
	Rehabilitation & B/T of Paras-Baila					
3	Kund Road - 17 KM (ADB)	Balakot	98.500	98.500	0.000	6/30/2008
	Rehabilitation & B/T of Hassa					
4	Kanshian Road 12 km (ADB)	Balakot	68.000	68.000	0.000	6/30/2008
	Rehabilitation of Balakot Hangrai					
4	Road - 17 KM (ADB)	Balakot	28.000	28.000	0.000	6/30/2008
_	Rehabilitation & B/T of Shinkiari					
/	Nawaz abad Road - 27 KM (ADB)	Mansehra	148.140	148.140	0.000	6/30/2008
	Rehabilitation of Battal Sachan via					
۵	Sathan Gali Road - 22 KM (ADB)	Mansehra	95.197	95.197	0.000	6/30/2008
°	Rehabilitation of Nawaz Abad	Mansema	95.197	93.197	0.000	0/30/2008
	Devli Road - 7.5 KM (ADB)	Mansehra	47.615	47.615	0.000	6/30/2008
<u>_</u>	Rehabilitation of Jabbar Chungari	Iviansema	47.013	47.013	0.000	0/30/2000
	Road - 7 KM (ADB)	Mansehra	16.000	16.000	0.000	6/30/2008
<u>_</u>	Rehabilitation of Bajna Ichrian	Iviansema	10.000	10.000	0.000	0/30/2000
10	Road - 6 KM (ADB)	Mansehra	27.000	27.000	0.000	6/30/2008
	Rehabilitation & B/T Shahelia	Iviariseriia	27.000	27.000	0.000	0/30/2000
10	Chowk to Mangloor - 9 KM (ADB)	Mansehra	32.000	32.000	0.000	6/30/2008
<del></del>	Rehabilitation of Shoukat Abad	anoonia	32.000	02.000	3.000	3,30,2000
10		Mansehra	18.000	18.000	0.000	6/30/2008
<u>-</u>	Rehabilitation of Perihna Lassan		10.000	. 5.000	3.000	5,50,2000
11	Nawab Road - 25 KM (ADB)	Mansehra	90.000	90.000	0.000	6/30/2008
<del>                                     </del>	Rehabilitation & B/T of Mansehra	manoonia	30.000	00.000	3.000	3,30,2000
12	Oghi Road - 32 KM (ADB)		195.620	195.620	0.000	6/30/2008
	Rehabilitation & B/T of Oghi					
13	Battagram Road - 14 KM (ADB)	Oghi	85.996	85.996	0.000	6/30/2008

PACKAGE	SCH	TEHSIL	LOCAL	LOCAL	FOREN	COMP DATE
			COST	ALLOC	ALLOC	
	Rehabilitation & B/T of Khaith					
	Serash Jabbar Baggar Road - 18					0/00/0000
3	KM (ADB)	Balakot	39.000	39.000	0.000	6/30/2008
	Rehabilitation & B/T of Ghanool					
	Batialy Parrang Road - 8 KM (ADB)	Balakot	36.000	36.000	0.000	6/30/2008
	Rehabilitation & B/T of MNJ					
_	Ghanool Gran Thawan Road - 4					
3	KM (ADB)	Balakot	6.000	6.000	0.000	6/30/2008
	Rehabilitation & B/T of Noori		40,000	40.000	0.000	0/00/0000
3	Chitta Par Road - 8 KM (ADB)	Balakot	12.000	12.000	0.000	6/30/2008
	Rehabilitation & B/T of Dheri					
4	Narah Batsangra Road - 12 KM	Dalakat	24 000	24 000	0.000	6/20/2000
4	(ADB) Rehabilitation & B/T of Talhatta	Balakot	21.000	21.000	0.000	6/30/2008
4		Polokot	6,000	6.000	0.000	6/30/2008
4	Surwai Road -4 KM (ADB)  Rehabilitation & B/T of Kashtra	Balakot	6.000	6.000	0.000	6/30/2008
	Sughdar Road with Link to Las					
1	Pattian - 10 KM (ADB)	Balakot	15.000	15.000	0.000	6/30/2008
4	Rehabilitation & B/T of Mohandri	Dalakut	15.000	15.000	0.000	0/30/2000
	Manoor Road - 16 KM (ADB)	Balakot	24.000	24.000	0.000	6/30/2008
	Rehabilitation of Bagrian Road -	Dalakut	24.000	24.000	0.000	0/30/2000
	2.5 KM (KFW)	Oghi	10.000	10.000	0.000	6/30/2008
	Rehabilitation of Bara Ziarat Gali		10.000	10.000	0.000	0/30/2000
	Gada Via Jalgai - 5 KM (KFW)	Mansehra	30.000	30.000	0.000	6/30/2008
	Rehabilitation of Bherkund Nokot		00.000	00.000	0.000	0/00/2000
	Road - 5.5 KM (KFW)	Mansehra	15.000	15.000	0.000	6/30/2008
	Rehabilitation of Chattar Plain to		10.000		0.000	0,00,200
	Balimang - 5 KM (KFW)	Mansehra	30.000	30.000	0.000	6/30/2008
	Rehabilitation of Nawaz Abad					
	Manda Gucha Road - 5.5 KM					
	(KFW)	Mansehra	15.000	15.000	0.000	6/30/2008
	Palmgali to Khabal Road - 5 KM					
	(KFW)	Oghi	24.000	24.000	0.000	6/30/2008
	Rehabilitation of Gali Gada Khan					
	Road - 4 KM (KFW)	Mansehra	38.500	38.500	0.000	6/30/2008
	Rehabilitation of Gavy to Bolyali					
	(Shingle) Road - 5 KM (KFW)	Kala Dhaka	12.000	12.000	0.000	6/30/2008
	Rehabilitation of Paras to Suwan					
	Road - 8 KM (KFW)	Balakot	2.400	2.400	0.000	6/30/2008
	Rehabilitation Pairan Khairabad					
	Road - 4 KM (KFW)	Mansehra	20.000	20.000	0.000	6/30/2008
	Rehabilitation of Shagai to Kalash					
	(Yaqoob) Ashary Shingle Road - 8		00,000	00.000	0.000	0/00/0000
	KM (KFW)	Kala Dhaka	20.000	20.000	0.000	6/30/2008
	Rehabilitation of Shamdhara Hawa					
	Call Tatan Do and A IZAA (IZEVA)	Ogbi	20.000	20.000	0.000	6/20/2022
	Gali Tatar Road - 4 KM (KFW)	Oghi	20.000	20.000	0.000	6/30/2008
	Rehabilitation & B/T of Afzal Abad		20,000	20.000	0.000	6/20/2000
	to Chiria - 7 KM (KFW)	Mansehra	20.000	20.000	0.000	6/30/2008
	Rehabilitation & B/T of Baffa		21 000	21 000	0.000	6/30/2000
	Kulharra Road - 5 KM	Mansehra	21.000	21.000	0.000	6/30/2008

PACKAGE	SCH	TEHSIL	LOCAL	LOCAL	FOREN	COMP DATE
			COST	ALLOC	ALLOC	
			0001	ALLOO	ALLOO	
	Rehabilitation & B/T of Baidra Link					
	road - 1.5 KM	Mansehra	4.500	4.500	0.000	6/30/2008
	Rehabilitation & B/T of Balakot					
	Bhangian Road - 5 KM (ADB)	Balakot	30.700	30.700	0.000	6/30/2008
	Rehabilitation & B/T of Bandi Praw					
			75.000	75.000		0/00/0000
	to Karori Bala via Chamyal - 4 KM Rehabilitation & B/T of Guli Bagh	Oghi	75.000	75.000	0.000	6/30/2008
	Dara Batang Road - 6 KM	Mansehra	22.400	22.400	0.000	6/30/2008
	Rehabilitation & B/T of Batkas to	Mariscrita	22.400	22.400	0.000	0/00/2000
	Lami - 5 KM	Mansehra	15.000	15.000	0.000	6/30/2008
	Rehabilitation & B/T of Bhoraj to					3,33,233
	Tappi Road - 5 KM	Mansehra	26.000	26.000	0.000	6/30/2008
	Reconstruction of bridge on Oghi					
	Darband road, KM 2 - 35 M	Oghi	10.500	10.500	0.000	6/30/2008
	Reconstruction of Baidra Gojra					0 /0 0 /0 0 0
	Road bridge on River Siran - 30 M		9.000	9.000	0.000	6/30/2008
	Reconstruction of bridge on					
	Thakot Darband road, KM 21 - 45 M	Oghi	13.500	13.500	0.000	6/30/2008
	Rehabilitation & B/T of Chakia	Ogrii	13.500	10.000	0.000	0/30/2000
	Narbeer Road	Mansehra	18.000	18.000	0.000	6/30/2008
	Construction of Bridges on					0.00.00
	Mansehra-Oghi Road in KM-6 &					
5	KM-14 - 240 M (ADB)	Mansehra	62.112	62.112	0.000	6/30/2008
	Construction of sub structure,	I				
	launching and carriage of Bailey					
	Bridge Baila Manoor	Balakot	5.554	5.554	0.000	6/30/2008
	Construction of sub structure,	I				
	launching and carriage of Bailey Bridge Bhojna-I	Balakot	5.707	5.707	0.000	6/30/2008
	Construction of sub structure,	Dalakot	3.707	3.707	0.000	0/30/2000
	launching and carriage of Bailey					
	Bridge Bhojna-II	Balakot	5.901	5.901	0.000	6/30/2008
	Construction of sub structure,					
	launching and carriage of Bailey					
	Bridge Dadar	Mansehra	4.906	4.906	0.000	6/30/2008
	Construction of sub structure,					
	launching and carriage of Bailey		4.040	4 0 4 0	0 000	0/20/2000
	Bridge Ghanool No.1  Construction of sub structure,	Balakot	4.949	4.949	0.000	6/30/2008
	launching and carriage of Bailey					
	Bridge Jared	Balakot	6.475	6.475	0.000	6/30/2008
	Construction of sub structure,	Balanot	0.170	0.170	0.000	0/00/2000
	launching and carriage of Bailey					
	Bridge Sheshal Katha, FMR KM					
	14	Balakot	5.248	5.248	0.000	6/30/2008
	Construction of Dar Seeri Steel	I				
	Bridge - 83 M	Mansehra	14.110	14.110	0.000	6/30/2008
	Rehabilitation B/T of Fareed Abad	_		00.000		0/00/000
	Bonja Road - 10 KM (ADB)	Balakot	62.000	62.000	0.000	6/30/2008

PACKAGE	SCH	TEHSIL	LOCAL	LOCAL	FOREN	COMP DATE
			COST	ALLOC	ALLOC	
	Rehabilitation & B/T of Gali Badral					
		0.1.	04000	04.000	0.000	0/00/0000
	road to Seri Goria Road - 2 KM Rehabilitation & B/T of	Oghi	24.000	24.000	0.000	6/30/2008
	Rehabilitation & B/T of Hamsherian Timber Khola Road -					
	2 KM	Mansehra	18.000	18.000	0.000	6/30/2008
	Rehabilitation & B/T of Hazara	Mansonia	10.000	10.000	0.000	0/00/2000
	University to Jabba Road - 8.5 KM	Mansehra	32.000	32.000	0.000	6/30/2008
	Rehabilitation & B/T of KKH to					
	Baffa - 3.5 KM	Mansehra	9.000	9.000	0.000	6/30/2008
	Rehabilitation & B/T Kawai					
	Shunga Road - 5 KM (ADB)	Balakot	25.000	25.000	0.000	6/30/2008
	Rehabilitation & B/T of Lami To			4		0/00/000
	Khabal - 5 KM	Mansehra	15.000	15.000	0.000	6/30/2008
	Rehabilitation & B/T of Landai to	Manaahaa	40,000	10,000	0.000	6/20/2000
	Khawajghan road - 2.5 KM Rehabilitation & B/T of Link Road	Mansehra	12.000	12.000	0.000	6/30/2008
	Khawari Nanoha - 6 KM	Mansehra	24.000	24.000	0.000	6/30/2008
	Rehabilitation & B/T of Link Road	Mansema	24.000	24.000	0.000	0/30/2000
	Pairan Lunda - 6 KM	Mansehra	9.000	9.000	0.000	6/30/2008
	Rehabilitation & B/T of Link Road		0.000	0.000	0.000	0/00/2000
	Tanda Shinkiari - 5 KM	Mansehra	4.000	4.000	0.000	6/30/2008
	Rehabilitation & B/T of Maira					
	Amjad Ali Road - 6 KM	Mansehra	19.000	19.000	0.000	6/30/2008
	Rehabilitation & B/T of Mansehra					
	Baidra Gojra Baidra Road - 16.5					
	KM	Mansehra	48.000	48.000	0.000	6/30/2008
	Rehabilitation & B/T of Mansehra					
	Bus Stand to Pano - 2.5 KM					0/00/000
	(KFW)	Mansehra	10.000	10.000	0.000	6/30/2008
	Rehabilitation & B/T MNJ Sangar	Balakot	51.000	51.000	0.000	6/30/2008
<u> </u>	Gohar Bandi Road - 7 KM (ADB) Rehabilitation & B/T of Naryala Siri		31.000	31.000	0.000	0/30/2000
	Neriabilitation & B/T of Naryala Sili					
	Mehr Gul Thakra road - 14 KM	Oghi	42.000	42.000	0.000	6/30/2008
	Rehabilitation & B/T of Nika Pani				0.000	0,00,200
	to Chambari road - 13 KM	Oghi	39.000	39.000	0.000	6/30/2008
	Rehabilitation & B/T of Panialy					
	Road to Babral - 4 KM	Mansehra	12.000	12.000	0.000	6/30/2008
	Construction of Parore					
	Suspension Bridge - 75 M		6.000	6.000	0.000	6/30/2008
	Reconstruction of Pattan Des					
	Chorkalan Bridge - 90 M	Balakot	27.000	27.000	0.000	6/30/2008
	Rehabilitation & B/T of Pattan Des	Delekat	00 000	60.000	0.000	6/20/2022
	Road - 15 KM (ADB)	Balakot	69.000	69.000	0.000	6/30/2008
	Rehabilitation & B/T of Phulra	Mansehra	90 500	90.500	0.000	6/30/2008
	Mohar Darband Road - 3 KM Reconstruction of Batkass RCC		80.500	80.500	0.000	0/30/2008
	Bridge - 35 M	Mansehra	10.500	10.500	0.000	6/30/2008
	Reconstruction of 2 Nos RCC	Manoonia	10.000	10.000	0.000	3/33/2330
	Bridges at Suan road - 30 M	Balakot	9.000	9.000	0.000	6/30/2008

PACKAGE	SCH	TEHSIL	LOCAL	LOCAL	FOREN	COMP DATE
			COST	ALLOC	ALLOC	
	Reconstruction of Khaki Bridge at					
	Siran River - 190 M	Mansehra	57.000	57.000	0.000	6/30/2008
	Reconstruction of Kaghan Bela			0.000	0.000	0/00/0000
	Bridge - 76 M	Balakot	6.000	6.000	0.000	6/30/2008
	Reconstruction of Hamsherian	Mansehra	18.000	18.000	0.000	6/30/2008
	bridge on River Icher - 60 M  Reconstruction of bridge on		16.000	16.000	0.000	0/30/2006
	Balakot to Garhi Habibullah Road,					
	KM 15 - 45 M	Balakot	13.500	13.500	0.000	6/30/2008
	Recogntruction of Nadi Hari walla		10.000	10.000	0.000	0/00/2000
	Bridge - 60 M	Balakot	18.000	18.000	0.000	6/30/2008
	Rehabilitation & B/T of Chinar					
	Road - 1.5 KM (ADB)	Mansehra	22.332	22.332	0.000	6/30/2008
	Repair of bridges on Bajna road,					
	KM 1 & 3 - 30 M	Mansehra	1.800	1.800	0.000	6/30/2008
	Repair of Shinkiari Suspension					
	Bridge - 160 M	Mansehra	9.600	9.600	0.000	6/30/2008
	Repair of Garhi Habibullah Steel					
	Bridge - 61 M	Balakot	0.964	0.964	0.000	6/30/2008
	Repair/Widening of bridges on					
	Baffa Doraha Ichrian Road, KM 3		0.500	0.500	0.000	0/00/0000
	and 4 - 30 M	Mansehra	2.500	2.500	0.000	6/30/2008
	Rehabilitation & B/T of Sehrari to	Oghi	42.000	42.000	0.000	6/30/2008
	Namshehra via Nariala - 6 KM Rehabilitation & B/T of Shahkot		42.000	42.000	0.000	0/30/2000
	Namshera road - 4 KM	Oghi	15.000	15.000	0.000	6/30/2008
	Reconstruction of bridge on		10.000	10.000	0.000	0,00,200
	Shinkiari Dadar Road Km 9 - 15 M	Mansehra	4.500	4.500	0.000	6/30/2008
	Rehabilitation & B/T of Shohal					
	Mazullah Jabri Allari Road - 14 KM					
	(ADB)	Balakot	56.891	56.891	0.000	6/30/2008
	Repair of Suspension Bridge at					
	Balakot - 70 M	Balakot	4.200	4.200	0.000	6/30/2008
	Rehabilataion of Jared Bazar to					0/00/0000
	Nakkian Jared - 5 KM (KFW)	Balakot	30.000	30.000	0.000	6/30/2008
	Rehabilation of Garhi Habibullah to		10,000	10 000	0.000	6/20/2009
	Jabi Road - 3.5 KM (KFW)  Rehabilitation of Kaith Sarash to	Balakot	18.000	18.000	0.000	6/30/2008
	Dandar Road - 4 KM (KFW)	Balakot	22.000	22.000	0.000	6/30/2008
	Rehabilitation of Shohal Muzullah		22.000	22.000	0.000	0/30/2000
	Khangiri Road - 8 KM (KFW)	Balakot	48.000	48.000	0.000	6/30/2008
	Rehabilitaion Hotar to Shandgran			101000		0,00,000
	Road 1 KM	Oghi	0.200	0.200	0.000	6/30/2008
	Rehabilitation of Bandi Shungli					
	Seri Kohani Road - 18 KM	Oghi	1.000	1.000	0.000	6/30/2008
	Rehabilitaion Khand Gran to Gidi					
	Bugla - 4 KM	Oghi	0.400	0.400	0.000	6/30/2008
	Rehabilitation & B/T of Chattar					
	Plain to Bali Mong - 3 KM	Mansehra	3.600	3.600	0.000	6/30/2008
	Rehabilitation & B/T of Ghandian	l., .	,			0/00/2222
	Lung Sharif - 4 KM	Mansehra	4.800	4.800	0.000	6/30/2008

PACKAGE	SCH	TEHSIL	LOCAL	LOCAL	FOREN	COMP DATE
			COST	ALLOC	ALLOC	
	Rehabilitation of Jabbori to Banda					
	Geesuch - 3 KM	Mansehra	2.500	2.500	0.000	6/30/2008
	Rehabilitation of B/T of Kalgan					
	Link Road - 1 KM	Mansehra	1.200	1.200	0.000	6/30/2008
	Rehabilitation & B/T of KKH to					
	Serian Ahl Road - 1 KM	Mansehra	1.800	1.800	0.000	6/30/2008
	Link Road BHU Shergarh to					
	Kumarian - 2 KM	Oghi	0.200	0.200	0.000	6/30/2008
	Rehabilitation & B/T of Malkan					
	Hilkot - 2 KM	Mansehra	2.400	2.400	0.000	6/30/2008
	Rehabilitation of Mian Road to					
	Bankot - 2 KM	Oghi	0.200	0.200	0.000	6/30/2008
	Rehabilitation & B/T of Nasardi	l., .				0/00/000
	Chattar Plain - 1 KM	Mansehra	1.200	1.200	0.000	6/30/2008
	Rehabilitation & B/T of Oghi Battal					0/00/000
	to Saloona Road - 1 KM	Mansehra	1.200	1.200	0.000	6/30/2008
	Rehabilataion of Khola Darwesh					0/00/000
	Abad to Tanger Road - 2 KM	Balakot	0.800	0.800	0.000	6/30/2008
	Rehabilation of Garhi Habibullah to					0/00/000
	Bhuraj Road - 2 KM	Balakot	1.200	1.200	0.000	6/30/2008
	Rehabilitaion of Bandi Guldar					0/00/000
	Shera Road - 2 KM	Oghi	0.200	0.200	0.000	6/30/2008
	Rehabilitaion of Dana Kalas Road	<u> </u>				0/00/000
	1 KM	Oghi	0.300	0.300	0.000	6/30/2008
	Rehabilitaion of Jiskot Road - 2		0.400	0.400		0/00/000
	KM	Oghi	0.400	0.400	0.000	6/30/2008
	Rehabilitaion of Kaloo to Basti		0.000	0.000	0 000	0/00/0000
	Road - 3 KM	Oghi	0.200			
	Rehabilitaion of Kamlorian Road	Oghi	0.300	0.300	0.000	6/30/2008
	Rehabilitaion of Masum Seri		0.200	0.200	0.000	6/20/2000
	Chakkal Road - 5 KM Rehabilitaion of Shergarh to	Oghi	0.300	0.300	0.000	6/30/2008
	1		0.500	0.500	0.000	6/20/2000
	Batkarar Road - 7 KM	Oghi	0.500	0.500	0.000	6/30/2008
	Rehabilitaion of Shergarh to Seri		0.500	0.500	0.000	6/20/2009
	Goria Road - 7 KM Rehabilitaion Pham Gali Titoli - 2	Oghi	0.500	0.500	0.000	6/30/2008
	KM	Oghi	0.400	0.400	0.000	6/30/2008
	Rehabilitation of B+R Khandgran		0.400	0.400	0.000	0/30/2000
	Road - 1 KM	Oghi	0.500	0.500	0.000	6/30/2008
	Rehabilitation of Bahatian Ghanool		0.500	0.500	0.000	0/30/2000
	Road - 2 KM	Balakot	0.600	0.600	0.000	6/30/2008
	Rehabilitation of Baila to Sachan		0.000	0.000	0.000	0/00/2000
	Road - 3 KM	Balakot	1.200	1.200	0.000	6/30/2008
	Rehabilitation of Bangian road - 4		1.200	1.200	0.000	0/00/2000
	KM	Balakot	1.200	1.200	0.000	6/30/2008
	Rehabilitation of Batkarar to		1.200	1.200	0.000	0,00,200
	Sobrian Road - 2 KM	Balakot	0.600	0.600	0.000	6/30/2008
	Rehabilitation of Balakot Satbani		5.500	3.000	3.000	2.33,2300
	Kund Bungalow Road - 9 KM					
	(KFW)	Balakot	54.000	54.000	0.000	6/30/2008
	Rehabilitation of Garhi Habibullah		3500	5 1.000	3.000	5,35,2500
	to Bhuraj Road - 3 KM (KFW)	Balakot	18.000	18.000	0.000	6/30/2008
	pio bilulaj Noau - 3 NIVI (NEVV)	Dalakot	10.000	10.000	0.000	I 0/30/2000

PACKAGE	SCH	TEHSIL	LOCAL	LOCAL	FOREN	COMP DATE
			COST	ALLOC	ALLOC	
	Rehabilitation of Kawai to Paror Road - 2 KM	Balakot	0.800	0.800	0.000	6/30/2008
	Rehabilitation of Shahgai to Narwa Bajmori Road - 6 KM Rehabilitation of Mangli to Mitikot	Balakot	2.000	2.000	0.000	6/30/2008
	Road - 6 KM (KFW)  Rehablitation of Bagwai road - 2	Balakot	36.000	36.000	0.000	6/30/2008
	KM  Rehablitation of Bandi Sadiq	Oghi	0.100	0.100	0.000	6/30/2008
	Road - 1.5 KM  Rehablitation of Chajjar road - 2	Oghi	0.400	0.400	0.000	6/30/2008
	KM Rehablitation of Chinkot road - 2	Oghi	0.100	0.100	0.000	6/30/2008
	KM Rehablitation of Chulandrian road	Oghi	0.500	0.500		6/30/2008
	1 KM Rehablitation of Darband Chapper		0.150			6/30/2008
	Road - 2 KM Rehablitation of Dehran Banda road - 4 KM	Oghi Oghi	0.300			6/30/2008 6/30/2008
	Rehablitation of Drainage of Oghi Bazar - 6 KM		1.200	1.200		6/30/2008
	Rehablitation of Haji Qamar Karmati road - 3 KM		0.600			
	Rehablitation of Horgarh Bridge Rehablitation of Jabbi road - 2 KM	Oghi	0.300	0.300	0.000	6/30/2008
	Rehablitation of Jaithian Tanoli	Oghi	0.100	0.100		6/30/2008
	road - 2 KM Rehablitation of Karkala road - 1 KM	Oghi Oghi	0.500		0.000	
	Rehablitation of Neel Batla road Rehablitation of Pham Gali to	Oghi	0.500	0.500		
	Nasapai road - 1 KM Rehabilitation of Horgarh Road - 1	Oghi	0.600	0.600	0.000	6/30/2008
	KM Rehablitation of Poodnial road - 2	Oghi	0.200	0.200	0.000	6/30/2008
	KM Rehablitation of Angar Belian	Oghi	0.150	0.150	0.000	6/30/2008
	Naka road - 2 KM Rehablitation of B+R Shahkot	1	0.500	0.500		
	Road - 2 KM  Rehablitation of B+R Sokal Road -	Oghi	1.000	1.000		
	1 KM Rehablitation of Bajna Naryali road		0.500	0.500 0.050		
	- 3 KM Rehablitation of Bandi Paraw Chamiyal road	Oghi Oghi	0.050			
	Rehablitation of Bandi Shungli Banangar Gali Sung road - 6 KM		0.300			
	Rehablitation of Bandi Shungli to Naryala Tendki Road - 1 KM		0.100			

PACKAGE	SCH	TEHSIL	LOCAL	LOCAL	FOREN	COMP DATE
			COST	ALLOC	ALLOC	
	Rehablitation of Bankot road					
	Bangash Banda road - 2 KM	Oghi	0.300	0.300	0.000	6/30/2008
	Rehablitation of Basti Adam Khan	I				
	road - 1 KM	Oghi	0.150	0.150	0.000	6/30/2008
	Rehablitation of Baradar road - 2					_,,
	KM	Oghi	0.300	0.300	0.000	6/30/2008
	Rehablitation of Chaghbut road - 5 KM	Oghi	0.300	0.300	0.000	6/30/2008
	Rehablitation of Chameeri road - 2 KM	Oghi	0.300	0.300	0.000	6/30/2008
	Rehablitation of Chijri Belian road -	- 3				
	2 KM	Oghi	0.400	0.400	0.000	6/30/2008
	Rehablitation of Dehran road - 5					
	KM	Oghi	0.400	0.400	0.000	6/30/2008
	Rehablitation of Gali Badral to					
	Thakra road - 12 KM	Oghi	0.500	0.500	0.000	6/30/2008
	Rehablitation of Ghanian road - 2					
	KM	Oghi	0.400	0.400	0.000	6/30/2008
	Rehablitation of Ghanian to					
	Ghanian Bala road - 2 KM	Oghi	0.500	0.500	0.000	6/30/2008
	Rehablitation of Ghanian to					
	Shahtoot road - 8 KM	Oghi	0.400	0.400	0.000	6/30/2008
	Rehablitation of Hotar Naryani					
	Road - 1 KM	Oghi	0.100	0.100	0.000	6/30/2008
	Rehablitation of Khamian Sehra					
	Gali Road - 8 KM	Oghi	0.600	0.600	0.000	6/30/2008
	Rehablitation of Kangar Banda					
	road - 1 KM	Oghi	0.100	0.100	0.000	6/30/2008
	Rehablitation of Karori Kharyala					
	road	Oghi	0.800			
	Rehablitation of Kot road - 2 KM	Oghi	0.200	0.200	0.000	6/30/2008
	Rehablitation of Lamba Naka road	1				
	& Culverts	Oghi	0.300	0.300	0.000	6/30/2008
	Rehablitation of Malookra road - 2					
	KM	Oghi	0.200	0.200	0.000	6/30/2008
	Rehablitation of Manchora road - 2					
	KM	Oghi	0.200	0.200	0.000	6/30/2008
	Rehablitation of Mir Bandi road - 1					
	KM	Oghi	0.200	0.200	0.000	6/30/2008
	Rehablitation of Nika Pani to Kajla					
	road - 3 KM	Oghi	0.500	0.500	0.000	6/30/2008
	Rehablitation of Sarra to Devel					
	Gali road - 8 KM	Oghi	0.600	0.600	0.000	6/30/2008
	Rehablitation of Sambal Boot			0.000	0.000	0/00/0000
	Road - 5 KM	Oghi	0.300	0.300	0.000	6/30/2008
	Rehablitation of Shamdhara to	1				0/00/2222
	Feroz Bands - 2 KM	Oghi	0.200	0.200	0.000	6/30/2008
	Rehablitation of Sheikhabad road -					0.00-1
	2 KM	Oghi	0.200	0.200	0.000	6/30/2008
	Rehablitation of Taras Bai road - 1			6.45-		0/00/00==
	KM	Oghi	0.150	0.150	0.000	6/30/2008

WSS Bada Ghanool   Balakot   0.194   0.194   0.000	IP DATE
Mansehra   2.500   2.500   0.000	
WSS Bada Ghanool   Balakot   0.194   0.194   0.000	
WSS Bada Ghanool   Balakot   0.194   0.194   0.000	6/30/2008
WSS Jahgrian to Urban   Balakot   0.300   0.300   0.000	
Construction of 20 H/Pumps   Balakot   1.500   1.500   0.000	6/30/2008
WSS Kai Moh:Dogian         Balakot         0.100         0.100         0.000           WSS Shishar Mehmooabad         Balakot         0.700         0.700         0.000           WSS Chapranto Haroori         Balakot         0.200         0.200         0.000           Reconstruction of Streets Garhi Habibuallah         Balakot         1.000         1.000         0.000           Reconstruction of Streets Sehri Naral         Balakot         0.500         0.500         0.000           Reconstruction of Streets of Karnol Syedian         Balakot         0.500         0.500         0.000           Reconstruction of Streets Bessian Syedian         Balakot         0.500         0.500         0.000           Reconstruction of Streets Bessian Syedian         Balakot         0.600         0.600         0.000           Reconstruction of Streets Bessian Syedian         Balakot         0.600         0.600         0.000           Reconstruction of Streets Bessian Syedian         Balakot         0.600         0.600         0.000           Reconstruction of Streets Bessian Sealakot         0.600         0.600         0.000         0.000           Reconstruction of Streets Shohal Najif Khan Sealakot         Balakot         0.500         0.500         0.000           Reconstruct	6/30/2008
WSS Shishar Mehmooabad   Balakot   0.700   0.700   0.000	6/30/2008
WSS Chapranto Haroori   Balakot   0.200   0.200   0.000	3/30/2008
Reconstruction of Streets Garhi   Habibuallah   Balakot   1.000   1.000   0.000     Reconstruction of Streets Sehri   Naral   Balakot   0.500   0.500   0.000     Reconstruction of Streets of Karnol   Balakot   0.500   0.500   0.000     Reconstruction of Streets Karnol   Syedian   Balakot   0.500   0.500   0.000     Reconstruction of Streets Bessian   Balakot   0.500   0.500   0.000     Reconstruction of Streets Jagir   Balakot   0.600   0.600   0.000     Reconstruction of Streets Jagir   Balakot   0.600   0.600   0.000     Reconstruction of Streets Hassari   Balakot   0.500   0.500   0.000     Reconstruction of Streets Hassari   Balakot   0.500   0.500   0.000     Reconstruction of Streets Shohal   Balakot   0.700   0.700   0.000     Reconstruction of Streets Shohal   Balakot   0.600   0.600   0.000     Reconstruction of Streets Narrah   Balakot   0.600   0.600   0.000     Reconstruction of Streets Shohal   Najif Khan   Balakot   0.400   0.400   0.000     Reconstruction of Streets Darra   Balakot   0.500   0.500   0.000     Reconstruction of Streets Darra   Balakot   0.500   0.500   0.000     Reconstruction of Streets Sohal   Balakot   0.500   0.500   0.000	5/30/2008
Reconstruction of Streets Garhi Habibuallah   Balakot   1.000   1.000   0.000     Reconstruction of Streets Sehri Naral   Balakot   0.500   0.500   0.000     Reconstruction of Streets of Karnol   Balakot   0.500   0.500   0.000     Reconstruction of Streets Karnol Syedian   Balakot   0.500   0.500   0.000     Reconstruction of Streets Bessian   Balakot   0.500   0.500   0.000     Reconstruction of Streets Jagir   Balakot   0.600   0.600   0.000     Reconstruction of Streets Jagir   Balakot   0.600   0.600   0.000     Reconstruction of Streets Telhatta   Balakot   0.500   0.500   0.000     Reconstruction of Streets Hassari   Balakot   0.500   0.500   0.000     Reconstruction of Streets Shohal Mazullah   Balakot   0.700   0.700   0.000     Reconstruction of Streets Garlat   Balakot   0.800   0.800   0.000     Reconstruction of Streets Shohal Najif Khan   Balakot   0.600   0.600   0.000     Reconstruction of Streets Tarrana   Balakot   0.500   0.500   0.000     Reconstruction of Streets Darra Shohal   Balakot   0.500   0.500   0.000     Reconstruction of Streets Sohal Maidan   Balakot   0.500   0.500   0.000     Reconstruction of Streets Sohal Maidan   Balakot   0.500   0.500   0.000     Reconstruction of Streets Sohal Maidan   Balakot   0.500   0.500   0.000     Reconstruction of Streets Sohal Maidan   Balakot   0.500   0.500   0.000     Reconstruction of Streets Sohal Maidan   Balakot   0.500   0.500   0.000	5/30/2008
Naral	6/30/2008
Reconstruction of Streets Karnol Syedian   Balakot   0.500   0.500   0.000	6/30/2008
Syedian	6/30/2008
Balakot	6/30/2008
Reconstruction of Streets Jagir   Balakot   0.600   0.600   0.000	
Reconstruction of Streets Telhatta   Balakot   0.800   0.800   0.000	5/30/2008
Balakot   0.800   0.800   0.000	5/30/2008
Balakot   0.500   0.500   0.000	6/30/2008
Mazullah         Balakot         0.700         0.700         0.000           Reconstruction of Streets Garlat         Balakot         0.800         0.800         0.000           Reconstruction of Streets Narrah         Balakot         0.600         0.600         0.000           Reconstruction of Streets Shohal Najif Khan         Balakot         0.400         0.400         0.000           Reconstruction of Streets Tarrana Shohal         Balakot         0.500         0.500         0.000           Reconstruction of Streets Sohal Maidan         Balakot         0.500         0.500         0.000           Reconstruction of Streets Bamphora         Balakot         0.500         0.500         0.000           Reconstruction of Streets Mangli         Balakot         0.500         0.500         0.000	6/30/2008
Reconstruction of Streets Garlat   Balakot   0.800   0.800   0.000	210010000
Reconstruction of Streets Narrah   Balakot   0.600   0.600   0.000	6/30/2008
Reconstruction of Streets Shohal Najif Khan   Balakot   0.400   0.400   0.000	6/30/2008
Najif Khan         Balakot         0.400         0.400         0.000           Reconstruction of Streets Tarrana         Balakot         0.500         0.500         0.000           Reconstruction of Streets Darra Shohal         Balakot         0.600         0.600         0.000           Reconstruction of Streets Sohal Maidan         Balakot         0.500         0.500         0.000           Reconstruction of Streets Bamphora         Balakot         0.500         0.500         0.000           Reconstruction of Streets Mangli         Balakot         0.500         0.500         0.000	5/30/2008
Reconstruction of Streets Darra   Shohal   Balakot   0.600   0.600   0.000	6/30/2008
Reconstruction of Streets Darra   Balakot   0.600   0.600   0.000	5/30/2008
Maidan         Balakot         0.500         0.500         0.000           Reconstruction of Streets Bamphora         Balakot         0.500         0.500         0.000           Reconstruction of Streets Mangli         Balakot         0.500         0.500         0.000	6/30/2008
Bamphora         Balakot         0.500         0.500         0.000           Reconstruction of Streets Mangli         Balakot         0.500         0.500         0.000	6/30/2008
Reconstruction of Streets Mangli Balakot 0.500 0.500 0.000	
5 Balanot 0.500 0.500 0.000	5/30/2008
Decompliant of Otra 1 1/2 (1)	6/30/2008
Reconstruction of Streets Kaith	
	5/30/2008
Reconstruction of Streets Ghanool Balakot 0.500 0.500 0.000	6/30/2008
	5/30/2008
Reconstruction of Streets	
	6/30/2008
	5/30/2008
	5/30/2008
Reconstruction of Streets	6/30/2008

	FOREN	LOCAL	LOCAL	TEHSIL	SCH	PACKAGE
	ALLOC	ALLOC	COST			
					Reconstruction of Streets Kaghan	
6/30/2008	0.000		0.500	Balakot		
6/30/2008	0.000	0.500	0.500	Balakot	Reconstruction of Streets Naran	
0.100.1000.6	0.000	0.4.000			Solid Waste Management Project	
6/30/2008	0.000		34.298	Balakot	for Balakot	
6/30/2008	0.000	11.200	11.200	Balakot	Capacity Building of TMA Balakot	
					Left over 323 nos WSS schemes,	
6/30/2008	0.000	180.000	180.000	Balakot	TMA Balakot	
_,,					Solid Waste Management Project	
6/30/2008	0.000	15.000	15.000	Mansehra	for Tehsil Mansehra	
0/00/0000	0.000	44.000	44.000		Capacity Building of TMA	
6/30/2008	0.000	11.200	11.200	Mansehra	Mansehra	
6/20/2006	0.000	0.000	0 000	Manaahaa	General Bus Stand Mansehra	
6/30/2008 6/30/2008	0.000	0.200 1.000	0.200 1.000	Mansehra Mansehra	(Public Toilet)	
0/30/2000	0.000	1.000	1.000	Mansenra	Sufeda Road, Mansehra (Drain)  Dab No.1 Near Tameer-e-Nou	
					Public School (Drain & Street	
6/30/2008	0.000	1.200	1.200	Mansehra	Pavement)	
0/30/2000	0.000	1.200	1.200	Mansema	Aqsa Colony, Mansehra (Drain &	
6/30/2008	0.000	0.800	0.800	Mansehra	Street Pavement)	
0/00/2000	0.000	0.000	0.000		Muhalla Upper Chanani, near H/O	
					Munir, Mansehra (Drain & Street	
6/30/2008	0.000	0.500	0.500	Mansehra	Pavement)	
0,00,200	0.000	0.000	0.000	Mariooma	Left over 96 nos WSS schemes,	
6/30/2008	0.000	57.600	57.600	Mansehra	TMA Mansehra	
					Solid Waste Managemnet Project	
6/30/2008	0.000	8.000	8.000	Oghi	for Tehsil Oghi.	
6/30/2008	0.000	9.500	9.500	Oghi	Capacity Building of TMA Oghi	
					Rehabilitation of Pavement of	
					Streets / Drainage of Mauza	
					Bandi, Chatha, pattian, Birbut,	
					Phagora, Jiggi Neel Batla and	
6/30/2008	0.000	2.000	2.000	Oghi	Shungli	
					Rehabilitation of Pavement of	
					Streets / Drainage of Mauza	
6/30/2008	0.000	2.500	2.500	Oghi	Belian, Kolika and Tarawra	
					l : :	
					l : :	
0/00/0000	0.000	2 000	2 000			
6/30/2008	0.000	3.000	3.000			
0/00/0000	0.000	0.500	0.500			
6/30/2008	0.000	2.500	2.500			
					Streets / Mauza Jodan, Akhoon	
					Bandi, Numshera, Malhar, Karori,	
					Doga, Kharyala, Chamial, Nambal,	
6/30/2008	0 000	3 000	3 000		· · · · · · · · · · · · · · · · · · ·	
	0.000	2.500	3.000 2.500 3.000	Oghi Oghi		

PACKAGE	SCH	TEHSIL	LOCAL	LOCAL	FOREN	COMP DATE
	Rehabilitation of Pavement of		COST	ALLOC	ALLOC	
	Streets / Mauza Kathai.			/ LLCC	/ LLOO	
	Chulundrian and Khabal	Oghi	1.500	1.500	0.000	6/30/2008
	Rehabilitation of Pavement of		1.500	1.500	0.000	0/30/2000
	Streets / Mauza Nika Pani, Angar Behan, Ghazi kot, Chameri,					
	Chamb, Bela, Kajla, Jindri and					
	Baradar	Oghi	1.500	1.500	0.000	6/30/2008
	Rehabilitation of Pavement of	Ogrii	1.500	1.500	0.000	0/30/2000
	Streets / Mauza Oghi, Arbora &					
	Dharra	Oghi	3.000	3.000	0.000	6/30/2008
	Rehabilitation of Pavement of					
	Streets / Mauza Shamdhara	Oghi	2.000	2.000	0.000	6/30/2008
	Rehabilitation of Pavement of					
	Streets / Mauza Shanaya,					
	Doodkot, Devel, Khandgran,					
	Darra, Sokal, Shahkot, Chakli					
	Pansial, Karam etc	Oghi	1.500	1.500	0.000	6/30/2008
	Rehabilitation of Pavement of					
	Streets / Mauza Gali Badral, Bathu					
	Bandi, Seri Goria, Shergarh, Bajna					
	and Ismail Bandi, Ramkot	Oghi	2.500	2.500	0.000	6/30/2008
	Rehabilitation/Reconstruction of					
	office/ residential buildings of TMA					
	Oghi	Oghi	4.000	4.000	0.000	6/30/2008
	Left over 39 nos WSS schemes of					
	TMA Oghi	Oghi	24.300	24.300	0.000	6/30/2008

# ANNUAL WORKPLAN 2007-2008 NEW PROPOSED

Sector: District Reconstruction Unit	Livestock Shangla											
Reconstruction Agency:	DRU / Live STOCK Depar	SK Depa	rtment									
S#. i. Name of Project				Approved by		Estimated Cost	, Cost	Estimated	Allocati	Allocation for 2007 - 2008	2008	
ii. Location				DRAC/PSC/SSC	ပ္ပ	Fallindied	1 003					
				<b>ERA Board</b>		Total	Foreign	Foreign Expenditure Rupee	Rupee	Foreign	Total	
	) )	Tobeil		<b>ERRA</b> Council	=		Aid (FEC)	Aid (FEC) upto June 2007		exchange		Domorko
٧	'n	2	Δ	Dates of Approval	val							Nelligins
				& Completion)	<u>۔</u>			Total (F. Aid)				
			Approved	Date of	Date of							
			by	Approval	Approval Completion							
				Ne	<b>New Schemes</b>	S						

			0.000	
			.9	
2.000	2.000	2.000		
			000'9	
15/3/07	15/3/07	15/3/07		
DRAC	DRAC	DRAC		
Alpurai	Puran	Alpurai		
Chakisar	Aloch	Lilownai		
Const: of civil Veterinary Dispensary Chakisar	Const: of civil Veterinary Dispensary Puran	Const. of civil Veterinary Dispensary Lilownai	Total	

2.000

<	ONGOING PROJECTS Rs. In Million	NIL
(	Sub Total (Ongoing) Rs. In Million	NIF
a	NEW APPROVED PROJECTS Rs. In Million	000'9
ם	Sub Total (Approved) Rs. In Million	00'9
	UN-APPROVED PROJECTS Rs. In Million	NIF
ပ	Sub Total (Un-aproved) Rs. In Million	NIF
	TotalL (A+B+C) Rs. In Million	00'9

Program Manager DRU Shangla

Program Engineer DRU Shangla

# List of Union Councils, Patwar Circles and Villages

UNION	COUC	IL/PATWAR C	CIRC LE/VILI	LAGES WISE DATA		
Tehsil	S.No	U/C	Patwar Circlel	VILLAGE		
	1	Bher kund	Bher kunnd	Bherkund Utla, Harri Maira, Kehnian, Mari Safdar Shah, Neelor,		
			Khaki	Khaki		
	2	Lassan Takhral	Lasan Thakaral	Lassan Thakaral, Narwan ,Gehal ,Kaik , Nanoha,Mor Baffa Kalan,Manglore,Paish Gah		
		Tukinui	Khawari	Khawari, Jinkiari, Barat, Thali, Mohaian, Kareer		
	3	Dhodial	Argoshal	Dhodial Arghoshal		
		Bilodiai	Malkal	Dhodial Malkal, Shanai Bala, Gerwal		
	4 Behali Potha Potha ,Ogra ,Pakhwal Behali Behali , Garala , Husenia, Rehar Matyial					
	5	Hamsherian , Timber Khola , Mari Shah ,Mari Shah Wali, Maswal , Me Pano Dheri, Bherkund Tarla				
			Labar Kot, Kotkey			
	7	Pairan	Pairan	Paran ,Narbeer , Banda Sydian, Jabri , Shah Khail Ghari , Cherh, Mera Amjad Ali		
	8	Shinkiari	Shinkiari	Shinkiari ,Ukhrila , Badadi		
	9	Tarangri Sabar Shah	Tarangri Sabar Shah	Trangri Sabar Shah , Guli Bagh		
		Savai Silali	Nokot	Nokot, Terha Bala, Terha Payeen		
	10	Baffa	Baffa	Baffa, Bajore Khan Khaili, Baffa Lughmani, Baffa Dhodiari, Titwal, Lehari, Baffa Town		
	11	Sandesar	Sandesar	Sandesar, Chita Bata, Reerh		
	11	Sandesai	Mongan	Mongan ,Hathi Mera , Machi Pool		
	12	Attar Sesha	Attar Sesha	Atter Shesha, Mundhiar, Phagla, Kahoter, Jaba, Arab khan		
	13	Malik Pur	Malik Pur	Malik Pur , Shanai Tarli , Khwajgan , Sikandara , Sher pur , Bana Shaikhan ,Murad Pur		
\$	14	Shokat Abad	Afzal Abad	Afzal Abad ,Susal		
MANSEHRA	15	Inayat Abad	Inayat Abad	Inayat Abad , Banda Peeran , Chiti Gati , Ghandian , Lang , Hafeez Bhandi(Utli , Tarli)		
MAN	16	Sum Ellahi Mung	Darhial	Darhail , Timbri , Sum Elahi Mung		

UNION	COUC	IL/PATWAR (	CIRC LE/VIL	LAGES WISE DATA
Tehsil	S.No	U/C	Patwar Circlel	· VILLAGE
	17	Tanda	Tanda	Tanda , Bajna
	18	Parhana	Parhana	Perhana, Jhangi, Gujran, Thakar Mera
	10	Familiana	Kala Mera	Kala Mera , Thathi Kalan, Bandi Kenth
	19	Lasan	Lasan Nawab	Lasan Nawab ,Dheri, Shah Koki,Bai Boha ,Lyas
	19	Nawab	Palsalah	Palsalah , Dhanata, Karkala
			Sheki	Sheki, Chandoor, Budhan, Khamian
	20	Sawan Mera	Mangal Doga	Mangal Doga , Khel , Shah Kot , Trappi Khaiyala , Lower Garan ,Bareela , Suneyara Masand ,Mahal, Kund ,Sawan Mera
		Mera	Mohar Kalan	Mohar Kalan , Degree , Shaikh Wal , Saila Sinjli , Dher , Mohar Khurd , Jattan
			Phulra	Phulra, Karka, Kutera, Jogra, Mond Garan Taleyala, Bandi Ghulam haider, Sarni, Garwal
	21	Phulra	Matseri	Matseri, Bandi khan khail, Ahal Sehri, Kara, Sum, Timber, Mani wal, Patian, Darwaza
	21	Tiuna	Tarrari	Tarrari , Dum Nala Paen , Dum Nala Bala Kemal , Deverian , Shalayan , Batangi , Gujra E Gali ,Bandi dost Muhammad , Kawai , Darman , Kamar Mari , Tengeer , Ghazi kot
22 City # 1		Mansehra City # 1	Mansehra	Mansehra
	23	Mansehra City# 2	Mansehra	Mansehra
	24	Mansehra City # 3	Mansehra	Mansehra
	25	Mansehra City # 4	Mansehra	Mansehra
	26	Mansehra Rural	Mansehra	Ganda , Safaida , Hado Bandi
	27	Datta	Datta	Datta, Ghazi kot , Haryala , Khushala , Chakiah
	28	Jallu	Jallo	Jallo, Bhoraj , Blhag Bala, Blhag Pain , Mo Baffa Khurd , Shahilia
			Dabgran	Dabgran
	29	Bhogar Mang	Bhogar Mang	Bhorgar mang Bheri Baikh, Andrasi, Gran Thal Rathi, Baki, Kamal Doga, Chitta bata
	30	Jabori	Jabori	Jabori, Banda Gesach, Kanog, Chela bagh, Bobaila,
	31	Sachan	Sachan	Sachan, Kalas Rachari, Banda, Sacha Khuro Seri kumashian, Giar sacha,
	32	Jaber Devli	Jaber	Jabar,
	32	Jacob Devil	Panjool	Jacha, Panjool
	33	Hillkot	Hillkot	Hilkot, Chapri, Bagro, Dheri Haleem, Neel band Bali mang, Ashwal, Dehri numberdaran, Phula Malokra, Kund utla, Baleeja,

UNION	COUC	IL/PATWAR (	CIRC LE/VIL	LAGES WISE DATA		
Tehsil	S.No	U/C	Patwar Circlel	· VILLAGE		
	34	Chatter Plain	Lachimang	Lachimang, Dheri Saidullah, Sharkoolai, Ban Sacha, Kandal, Malkal, Gali gadda, Shakora , Khan		
	35	Battal Ba	tal	Battal, Khakhoo, Harori, Nasar di, Chalndri Soldhar, Karmang Pain, Karmang bala, Jalgali,		
	36	Ichrian	Ahl	Ahl, Bai tarli, Chinar kot, Salona, Herr Ichrian, Kotli bala, Kund tarla, Kotli tarli, Tar		
	30	Temran	Icharian	khanal		
	1	Kaghan	Kaghan Phagal	Kaghan, Phagal, Kalas, Jia mari, Karnal Bar, Pattan Dais,		
	2	Mohandri	Manoor	Manoor Arsala, Manoor bostan, Manoor Muhammad, Manoor Hafiz		
	3	Kowai	Jarad Kowai	Jared, Kowai, Paras , Bhonja		
	3	Kowai	Ghanool	<del>                                     </del>		
4 Ghand		Ghanool	-	Ghanool,		
			Sangar	Sangar, Hassam abad, Bhangian, Josacha,		
	5	Hangrai	Hangrai Baila Sacha	Hangrai, Galeela, Ban Bigar,		
	6	Sat Bani	Sat Bani	Baila Sacha, Bageel, Sohan, Shahkria, Choshal Satbani, Kaith Sirash, Jigari, Bandbara Patlang		
	7	Balakot	Balakot	Balakot, Mittikot, Tarrana, Shohal Najaf		
	8	Garlat	Garlat	Garlat, Nokot, Batkerrerr, Hassa, Kanshian		
	9	Shohal Mazullah	Shohal Mazullah	Shohal Moizullah, Jabri Kalseri, Lasoo sultani, Kanwara, Lasoo Zamindari, Patseri, Bajmori, Kummi, Khangeri		
	10	Talhatta	Talhatta	Talhatta, Lunda, Jabbi, Gulmaira, Sughdar, Batora, Hassara, Khashtera, Kot Bala, Pateeka		
VKOT	11	Ghari Habibullah	Ghari Habib ullah	Ghari, Barar kot		
BALAK	12	Karnol	karnol	Doga, Bisian, Jageer balola, Khair abad , Bhoraj, Sial , Karnol		
	1	Bandi Shungli	Bandi Shungli	Bandi, Chatta, Patian, Bheer batt		
			Phagora	Phagora, Jhagi, Neel batt, Shunglli		
	2	Balian	Balian	Bailian, Kolaka, tarawara		
	3	Darband	Darband	Darband, Maira, Dokanni, Fareed abad, Der batt		
			Chohian	Chohian, Bagwai, Dolarian, Ghumian Seri,		
	4	Dara Shanaya	Sokal	Sokal , Shahkot, Shakli Pansal, Karram, Shera, Bara , Bai barial		
		,	Shanaya	Shanaya, Dokor, Dewal, Khand gran, Dara		
	5	Dilbori	Dilbori	Dilbori, Bagrian, Jisskot, Ghanian		
Ш	6	Karorri	Karrori Namal	Karrori, Doga, Hariala, Chamyal, Namal, Nainbal, fatehbandi, Badral, Darda		
IH9c			Jhodhan	Kholian, Naryala Jhodha, Akho bandi, Namshera, Malhar		

Annex B

UNION	1000	IL/PAI WAK	CIRC LE/VII	LLAGES WISE DATA
Tehsil	S.No	U/C	Patwar	· VILLAGE
	7	Kathai	khatai	Khatai, Chalandiran, Kabal
	8	Nika Pani	Nika Pani	Nika pani, Angar Behn, Ghazi kot, chameri, chamb baila
			Kajla	Kajla, Jindri, Braderr
	9	Oghi	Oghi	Oghi, Arbora, Dharra,
	10	Shamdara	Shamdara	Shamdara,
	11	Sher garh	Sher Garh	Gali badral, Bithu bandi, Seri gorian, Shergarh, Bajna,
			ChanSair	Chan sair, Gujar bandi, ismail bandi, Reham kot
		Tribe		
	1	Basi Khail		
	2	Mada Khail		
ıKA	3	Hassan Zai		
KALA DHAKA	4	Nasrat Khail		
KALA	5	Aka Zai		

# NGOs/INGOs Working in Different Sectors Mansehra District

S.No.	Name of Implementer/NGO/INGO	Donor	Sector	NOC (issuance date)	Tehsil
1	Action Against Hunger	Action Against Hunger	Livelihood	23.05.2006	Balakot
	Action Against Hunger USA	Action Against Hunger	Transitional	06.11.2006	Balakot
2		USA	Relief		
	Agency for Cooperation and	OFDA/USAID	WATSAN,	25.09.2006	Balakot
3	Technical Development		Livelihood,		
4	Agha Khan Foundation	Agha Khan Foundation	Education	No NOC	Balakot
5	Agha Khan Foundation, IGFC Baluchistan	Not reported	Education	No NOC	Balakot
	American Red Cross and	American Red Cross and	Social	19.01.2007	Mansehra,
	Pakistan Red Crescent Society	Pakistan Red Crescent	Protection		Balakot
6		Society			
7	Anjuman Nawjawanan Charsada	GIVE-2 Asia	Livelihood	20.04.2007	Not Reported
	Caritas Switzerland	Caritas Switzerland	Education,	19.03.2007	Mansehra
			Livelihood,		
			Transitional		
8			Relief		
	Catholic Relief Service	Catholic Relief Service	WATSAN,	13.07.2006	Mansehra
			Livelihood,		
9			Education		
	China	People Republic of China	Health,	No NOC	Mansehra
10			Education		
	Church World Service	Church World Service,	Health,	13.12.2006	Balakot,
		Action by Churches	Environment,		Mansehra,
		Together Alliance	Social		Kaladhaka
			Protection,		
			Livelihood,		
			Transitional		
11			Relief		
	Citizent Network for Forigen	USAID	Livelihood	19.02.2007	Not
12	Affiars				Reported
	City Nazim Lahore	City Nazim Lahore	Education	No NOC	Mansehra,
13					Oghi
14	Concern Worldwide	Concern Worldwide	Livelihoo d	02.08.2006	Balakot
	DE Laas Gul Welfare	Not Reported	Livelihood	18.12.2006	Balakot
15	Programme				
	Denish Redcross/Pakistan Red	Denish Redcross	Health	26.12.2006	Balakot
16	Crescent Society				
17	DESCON	DESCON	Education	31.08.2006	Mansehra
18	Don Bosco Welfare Society	not reported	Education	13.07.2006	Balakot
	Dosti Foundation	Not Reported	Livelihood	11.10.2006	Not
19					Reported
	Food and Agriculture	not reported	Envirnoment	12.02.2007	Balakot
20	Organization				
	Foster Parents Plan	Foster Parents Plan	Livelihood	No NOC	Not
21	International	International			Reported

~	Name of	Donor	Soctor	NOC (issuance	Tobail
S.No.	Implementer/NGO/INGO	Donor	Sector	date)	Tehsil
22	France Kashmir	not reported	Education	No NOC	Balakot
	Friends Welfare	Japan Platform	Relief	No NOC	Mansehra,
23			Activities		Balakot
24	Gen Khalid	not reported	Education	No NOC	Mansehra
25	Government of South Korea	Govt of South Koria	Education	06.06.2006	Mansehra
26	Govt. of Italy	Govt. of Italy	Education	No NOC	Balakot
	Haashar	Concern Worldwide,	Livelihood,	24.06.2006	Mansehra
		UNICEF	Social		
27			Protection		
	Heritage Foundation Pakistan	Heritage Foundation	Education	03.07.2006	Mansehra
28		Pakistan			
	Humanity Development	Humanity Development	Health	15.12.2006	Mansehra
29	Organization	Organization			
30	Humanity Hope	Mercy USA	Education	24.06.2006	Oghi
31	ICI Pakistan	ICI Pakistan	Education	08.09.2006	Balakot
	Inter Faith League against	Kinder Not Hilfe+	Education	28.09.2006	Balakot
	Poverty	Bayerischer Verein zur			
		Unterstutzung in Pakistan			
32					
	International Catholic	International Catholic	Relief	No NOC	Not
33	Migration Commission	Migration Commission	Activities	1.2.1.2.2.2.2	Reported
	International Development	International Development	Education	13.12.2006	Mansehra
	Institute (IDI) and Food For	Institute (IDI)+Food For			
2.4	Hungry International	Hungry International's			
34		project	WATER AND	12.10.2006	D 11 .
2.5	International Federation of	International Federation of	WATSAN	13.10.2006	Balakot
35	Red Cross	Red Cross	****	22.00.2006	5.1.1
36	International Medical Corps	USAID	WATSAN	23.09.2006	Balakot
	International Organization for	International Organization	Transitional	04.01.2006	Not
27	Migration	for Migration	Relief		Reported
37	Indomedia at Dana	Cut alian XII alian (CXI)	WATCAN	04.07.2006	D.1.1.4
	International Rescue	Sticthing Vluchteling (SV),	WATSAN,	04.07.2006	Balakot,
	Committee	UNICEF, Sitcheing	Education,		Mansehra,
		vulchtelling International	Health,		Oghi
38		committee, International	Livelihood		
39	Intersos	Rescue Committee, FAO not reported	Education	No NOC	Balakot
40	Istambul Municipility	Istambul Municipility	Education	No NOC	Balakot
-10	Istituto Sindacale Perla	Italian Emergency	Education	25.07.2006	Balakot
	Cooperazione Allo Sviluppo	Programming funding	Laucanon	23.07.2000	Darakut
41	(ISCOS)				
7.1	Japan International	Japan International	Health	No NOC	Mansehra
42	Cooperation Agency	Cooperation Agency	11Cardi	1101100	IVIGIISCIII a
.2	Khanbahadur Lalbibi Welfare	Khanbahadur Lalbibi	Education	No NOC	Balakot
43	Trust	Welfare Trust			Duranot
	Kingdom of Saudi Arabia	kingdom of Saudi Arabia	Health	No NOC	Mansehra,
	Tangaoni oi baaan Arabia	mingaoin of Saudi Alaoid	11001011		Balakot,
					Oghi,
44					Kaladhaka
77	Kuwait Joint Relief Committee	Kuwait Joint Relief	Transitional	30.10.2006	Balakot
45	Sawan John Kener Committee	Committee	Relief	30.10.2000	שממאטנ
46	Kwaiti Red crescent	Kwaiti Red crescent	Health	12.06.2006	Balakot
10	12 vi aiti 1000 CiCocciil	12 want 1000 Croscellt	1100101	112.00.2000	Darakot

# Annex C

S.No	Name of Implementer/NGO/INGO	Donor	Sector	NOC (issuance date)	Tehsil
47	Light House Associates	Light House Associates	Education	27.10.2006	Mansehra
47	Makro	Turky Makro Habib	Education	12.08.2006	Balakot
40	Mercy Corps	European Commission	WATSAN,	26.05.2006	Mansehra
	liviercy corps	Humantarian Office+Office	Transitional	20.03.2000	ivialisellia
		for Forigen Desaster	Relief,		
		Assistance+Bereu of	Livelihood		
		Population Refugees	Liveilliood		
		Migration, Mercy Corps			
49		Wingration, Wiercy Corps			
.,	Mountain Glashair Protection	Mountain Glashair	Education,	04.05.2007	Mansehra,
50	Organization	Protection Organization	Health		Oghi
51	NCHD	NCHD	Education	02.03.2007	Mansehra
	Norvegian Church	Norvegian Church		24.06.2006	Balakot,
	Aid+Church World Services	Aid+Church World			Mansehra
52		Services			
	Norwegian Refugee Council	UNHCR, Europen	Transitional	21.12.2006	Mansehra
		Commission for	Relief, Social		
53		Humanitarian Aid Office	Protection		
	Oxfam	Oxfam	WATSAN,	12.06.2006	Balakot
			Social		
54			Protection		
55	PA Asi a	PA Asi a	Education	No NOC	Balakot
56	Pak Navy	Pak Navy	Education	No NOC	Mansehra
	PAKISTAN INSTITUTE OF	PAKISTAN INSTITUTE	Health	20.12.2006	Balakot
	COMMUNITY	OF COMMUNITY			
57	OPHTHALMOLOGY	OPHTHALMOLOGY			
	Pakistan Poverty Alleviation	Pakistan Poverty	Education	No NOC	Mansehra
58	Fund	Alleviation Fund			
	Pakistan Red Crescent Society	Pakistan Red Crescent	Education,	02.05.2007	Mansehra,
		Society, Netherlands Red	Health, Social		Balakot,
		Cross, International	Protection,		Oghi,
		Federation of Red Cross	Transitional		
			Relief		
59	D 1 - 1 D 1 : -	D 1 . 1 D 1	xx 1.1	N. NOG	D 1.1
60	Paktel Pakistan	Paktel Pakistan	Health	No NOC	Balakot
	Plan Pakistan	Ministry of Foreign Affairs	Education	No NOC	Mansehra
		Finland+CIDA+Philathropi			
61		st			
61	RDP	CONCERN WORLD	WATSAN	25.11.2006	Balakot
62	IVDI	WIDE	WAISAN	£J.11.2000	Daiakut
63	Red Cross	Red Cross	Education	No NOC	Balakot
	Red Cross+Agha Foundation	Red Cross+Agha	Education	No NOC	Balakot
64		Foundation			
65	Relief International	Philathrapist	Health	17.08.2007	Mansehra
	RWSSP	Department for		28.07.2006	Mansehra,
		international development			Oghi
66					- 5
	Saiban	Oxfam Novib	Livelihood	12.02.2007	Mansehra,
67					Balakot
68	Salvation Army	Salvation Army	Livelihood	20.01.2007	Balakot

S.No	Name of Implementer/NGO/INGO	Donor	Sector	NOC (issuance date)	Tehsil
69	Saudi Public Assistance for Pakistani Earthquake Victims (SPAPEV)	Saudi Public Assistance for Pakistani Earthquake Victims (SPAPEV)	Education	No NOC	Balakot, Mansehra, Oghi
70	Save the Children USA	Save the Children USA	Education	No NOC	Mansehra
71	SHELL Shirkat	SHELL UNFPA	Education Social	No NOC 27.10.2006	Balakot
72	Gah+Sangi+OAKF+SACHET +PAVHNA+ARC		Protection	27.10.2000	
73	Social Welfare Office	UNICEF	Social Protection	No NOC	Not Reported
74	SRSP	Pakistan Poverty Alleviation Fund	WATSAN	12.06.2006	Mansehra
75	Swiss Agency for Development and Cooperation	Swiss Agency for Development and Cooperation	Education, Health, Livelihood	14.07.2006	Balakot, Mansehra, Oghi
76	Tderre Des Hommes	Tderre Des Hommes	Social Protection	12.02.2007	Mansehra, Balakot
77	TEAM	Not Reported	Livelihood	12.07.2006	Not Reported
78	Technology Upgradation and Skill Development Company (TUSDEC)	Not Reported	Livelihood	12.10.2006	Not Reported
79	The International Catholic Migration Commission (ICMC)	The International Catholic Migration Commission	Livelihood	02.09.2006	Not Reported
80	UNICEF	UNICEF	WATSAN, Social Protection, Education	26.05.2006	Balakot, Mansehra, Oghi
81	United Nations Population Fund ( UNFPA )	UNFPA	Health	16.01.2007	Not Reported
82	USAID	USAID	Education	No NOC	Mansehra, Balakot
83	World Vision International	World Vision International, Aktion Deutschland hilft, Australia, Buffet foundation, Howard Buffet foundation, Hong Kong, Koria, Switzerland, USAID, CIDA, Korian International Cooperation Agency,	Education, Health, Livelihood, Social Protection, Relief activities	No NOC	Mansehra, Balakot, Oghi
84	Wrexham Maelor Hospital	Wrexham Maelor Hospital	Education	No NOC	Balakot

# **District Profile Development Team**

Earthquake Reconstruction and Rehabilitation Authority – ERRA					
Lt. Gen. Nadeem Ahmed	Deputy Chairman ERRA				
Khadija Khan	Chief Knowledge Management				
Abdul Akbar Shah	Research Officer				
Hina Tabassum Cheema	Research Officer				
Taniya Shah	Research Officer				
Waheed Ahmed	Research Officer				
Ishtiaq Ahmed Sandhu	GIS Specialist				
Zahid Malik	Data Analyst				
State Earthquake Reconstruction and Rehabilitation Agency - SERRA (AJK)					
Dr. Syed Asif Hussain	Director General – SERRA				
Dr. Syed Ghulam Haider Kazmi	Regional Planning Expert				
Malik M. Sadiq	District Planning Expert				
Muhammad Khan Ranjha	DRU, Bagh District Planning Expert				
Wunaninau Khan Kanjiia	DRU, Rawalakot				
Qaiser Alam Khan	District Planning Expert DRU, Muzzafarabad				
Provincial Earthquake Reconstruction and Rehabilitation Agency – PERRA (NWFP)  Mr. Habib Ullah Khan Director General - PERRA					
Musaddiq A. Khan	Provincial Planning Expert				
Mohammad Ashraf	District Planning Expert				
	DRU, Mansehra				
Abdul-Haleem & Faisal Azam	M&E Officers				
	DRU, Abbottabad				
Ayaz Gul	District Planning Expert				
	DRU, Battagram				
Noor-ul-Hadi	M&E Officer				
	DRU, Kohistan				
S.Bahadur Qutoshi	Senior Program Coordinator				
	DRU, Shangla				

# **Other Publications** Earthquake Reconstruction and Rehabilitation Authority (ERRA) **Published Annual Review 2005-06 District Profiles** 1. Rebuild Revive With Dignity & Hope 1. Muzaffarabad/Neelum **ERRA's Sector Wise Strategies** Rawalakot/Poonch 1. Rural Housing 3. Bagh 2. Urban Housing & Town Planning 4. Abbottabad 3. Health 5. Mansehera 4. Education 6. Battagram 5. Governance Shangla 6. Water Supply & Sanitation 8. Kohistan 7. Transport **ERRA Brochure** 8. Environment **ERRA Newsletter (Monthly)** 9. Livelihood 10. Power 11. Social Protection 12. Telecommunication Soon to be Published 1. Annual Review 2006-07 2. Case Studies ii-Livelihood Cash Grants Housing

iv-

Knowledge Management Cell (KMC)

Earthquake Reconstruction & Rehabilitation Authority (ERRA) Prime Minister's Secretariat (Public) Ph: +92-51-9030-967

Islamabad Fax: +92-51-9030-949

Social Sector (Health & Education)

URL: www.erra.gov.pk

Handling of IDPs

iii-